Oxfordshire County Council - Local Transport and Connectivity Plan

October 2021

Contents

Foreword	6
Executive summary	7
Introduction	12
Background	12
Our approach	12
This document	12
Integrated Sustainability Appraisal	13
COVID-19	14
Oxfordshire context	15
Oxfordshire Fair Deal Alliance	16
Non-local authority groups in Oxfordshire and the South East region	16
Policy context	
National	
Sub-National and regional	
Local	19
Evidence base	20
The challenge	21
Decarbonisation	21
The private car	21
Future growth	22
Connectivity	22
Wider challenges	22
Vision and themes	23
Vision	23
Headline targets	24
Supporting targets	25
Policies	25
Decarbonisation	26
Climate Change	26
UK Government	27
Transport Decarbonisation Plan	27
Oxfordshire Climate Action Framework	
Pathways to a zero carbon Oxfordshire	
Our approach to decarbonisation	
Walking and cycling	31
Transport user hierarchy	

Cycle and walking networks	
Local Cycling and Walking Infrastructure Plans	
Strategic Active Travel Network	
Greenways	
Community activation	40
Healthy place shaping	
Healthy Streets Approach	43
Health Impact Assessment	
Guidance and standards for new development	45
Low Traffic Neighbourhoods	
20-minute neighbourhoods	
School Streets	
Road safety	
Road safety	
20mph zones	
Equestrians	
Public transport	60
Bus strategy	60
Community transport	63
Park and ride	63
Rail strategy	65
Air travel and connectivity	67
Multi-modal travel	
Mobility hubs	70
Digital connectivity	72
Digital infrastructure	73
5G	74
Remote working	75
Environment, carbon and air quality	76
Embodied carbon	76
Clean Air and Zero Emission Zones	77
Zero emission vehicles	78
Green infrastructure	81
Network, parking and congestion management	83
Network management	84
Asset management	85
Parking management	

Parking enforcement	
Demand management	
Road schemes	
Smart infrastructure	
Innovation	
Passenger micromobility	
Shared mobility	
Connected and Autonomous Vehicles	
Unmanned Aerial Vehicles	
Living Lab	100
Innovation Framework	102
Data	103
Data	103
Modelling	104
Monitoring	105
Freight and logistics	107
Freight and Logistics Strategy	107
Freight consolidation	108
Cycle freight	110
Regional connectivity and cross-boundary working	112
What do we mean by regional strategy and cross-boundary working?	112
Why does Oxfordshire County Council champion partnership working?	112
What is Oxfordshire County Council's approach to working with others on infrastructure planning?	
Local connectivity	
Area transport strategies	
Transport corridor strategies	
Rural journeys	
Funding and implementation	
Policy to scheme process	
Implementation	
Funding	
Implementation plan	
Monitoring	
Key Performance Indicators	
Glossary	

Appendix 1 - Health Impact Assessment of Infrastructure Schemes Checklist 130				
Appendix 2 – Guidance and standards for new developments				
Appendix 2 – Parking guidance				
Cycle parking				
Motorcycle parking				
Other forms of micro-mobility				
Zero emission vehicle parking				
Private car parking				
Governance				
Fees and charges				
Coach parking				
Appendix 4 – Implementation plans				
Appendix 5 – LTP4 Area Strategy progress review				
Witney Area Strategy				
Carterton Area Strategy	143			
A40 Corridor Strategy				
Banbury Area Strategy				
Science Vale Area Strategy				
Oxford Transport Strategy				

Foreword

We have made good progress since the publication of the Local Transport Plan 4 in 2016. However, a more ambitious transport strategy is needed if we are to support our aspirations for economic growth, delivery of a zero-carbon transport system by 2040 and improved health and wellbeing in Oxfordshire.

We need to fundamentally reconsider how people move around the county. Current trends of car use have contributed to congestion and public health issues across the county. In order to address these challenges, we have to reduce the need to travel and discourage unnecessary individual private vehicle use.

We plan to do this by making walking, cycling, public and shared transport the natural first choice. The policies in this document set out how we will make these modes more attractive and create a balanced transport system.

Delivering this document will tackle challenges around climate change, air pollution and physical inactivity. It will also help to support economic and housing growth in the county. Critically, this document will improve the health and wellbeing of Oxfordshire residents and make Oxfordshire a better place to live.

Signature

Councillor Tim Bearder Cabinet Member for Highways Management

We recognise that in order to deliver our aspirations there will be considerable challenges. Delivering our vision will not be easy and there will be some tough decisions around how we use existing road space.

However, the health of Oxfordshire residents and the protection of our environment is paramount. The benefits of this approach will be felt by all people today in terms of improved health, cleaner air and easier journeys. It will also help to protect our environment for future generations.

Delivering this document will require work with a range of stakeholders. We have engaged with many of these during development of the LTCP and we will continue to work these partners as we move forward.

Engagement with stakeholders and the residents of Oxfordshire will also be crucial. We thank everyone who commented on the draft vision and welcome feedback on this document so that we can ensure it reflects the needs of people in Oxfordshire. Working together we can deliver the LTCP and a better Oxfordshire for all.

Signature

Councillor Duncan Enright Cabinet Member for Travel and Development Strategy

Executive summary

Local Transport Plans are statutory documents, required under the Transport Act 2008. We are calling ours the Local Transport and Connectivity Plan (LTCP), to better reflect our strategy both for digital infrastructure and for connecting the whole county. The LTCP covers the time period to 2050.

The LTCP outlines our long term vision for transport in the county and the policies required to deliver this. The LTCP vision and policies will be used to influence and inform how we manage transport and the types of schemes we implement.

This section provides a high level summary of our key messages so that everyone can understand what we are proposing. For further detail about what we are proposing please use the contents to navigate to the relevant section of the LTCP.

The LTCP at a glance

The LTCP outlines a clear vision to deliver a zero-carbon Oxfordshire transport system that enables the county to thrive whilst protecting the environment and making Oxfordshire a better place to live for all residents.

We plan to achieve this by reducing the need to travel, discouraging unnecessary individual private vehicle journeys and making walking, cycling, public and shared transport the natural first choice. The policies included in the LTCP are the tools that we believe are necessary to achieve this.

Why is a new Local Transport Plan needed?

The LTCP is required to reflect changes to policy and funding and account for new priorities such as decarbonisation.

The LTCP also represents an opportunity to adopt and implement a new way of thinking which considers people first and seeks to create healthy places whilst improving biodiversity and air quality.

How have we developed the LTCP?

We have developed and consulted upon the LTCP in 3 stages. The stages of development that we have conducted are:

- Stage 1 Topic Paper Engagement
- Stage 2 Development of Vision Document
- Stage 3 Development of LTCP and supporting documents

What are the challenges the LTCP needs to address?

In order to create an effective plan and deliver our vision it is important to first identify the key transport challenges. The challenges we identified are:

- Decarbonisation Delivering a zero-carbon transport system is a critical part of contributing to UK targets and addressing climate change.
- The private car A 36% increase in car vehicle miles since 1993 is having negative impacts on human health and the environment.
- Future growth Proposals for many new jobs and homes in the county will have a significant impact on our transport network.

- Connectivity There is a need to improve connectivity by all transport modes and also other forms of connectivity such as digital.
- Wider challenges Transport is also critical to addressing wider challenges, notably public health, inequalities, air quality, and safety.

What evidence has informed the LTCP?

The LTCP has been informed by a wide-ranging evidence base. The evidence base has been developed using available data from local, regional and national sources. The full evidence base and analysis can be found in the accompanying evidence base document.

What is the transport vision?

The vision outlines a clear long-term ambition for transport in the county and underpins the policies in this document.

"Our Local Transport Plan Vision is for a zero-carbon Oxfordshire transport system that enables all parts of the county to thrive.

Our transport system will enable the county to be one of the world's leading innovation economies, whilst supporting clean growth, tackling inequality and protecting our natural and historic environment. It will also be better for health, wellbeing, social inclusivity and education.

Our plan sets out to achieve this by reducing the need to travel and discouraging unnecessary individual private vehicle use through making walking, cycling, public and shared transport the natural first choice."

What are the key themes?

In support of the draft vision we have identified five proposed key themes. These are the specific areas we are seeking to transform through implementation of the vision. We have also identified the outcomes we hope to deliver for each key theme.



Outcome: Sustainable communities that are resilient to climate change, enhance the natural environment, improve biodiversity and are supported by our zerocarbon transport network.



Health

Outcome: Improved health and wellbeing and reduced health inequalities enabled through active and healthy lifestyle and inclusive, safe and resilient communities.



Place shaping

Outcome: Sustainable and resilient communities which provide healthy places for people and a high-quality environment capitalising upon the exceptional quality of life, vibrant economy and dynamic communities of our county.



Productivity

Outcome: A world leading business base that is sustainable, has created new jobs, products and careers for all communities and is supported by an effective, zero-carbon transport network.



Connectivity

Outcome: Communities are digitally connected, innovative technologies are supported and there is improved connectivity and mobility, across the county, enabling greater choice and seamless interchange between sustainable modes.

What are the LTCP's targets?

In order to track delivery of the vision and key themes we have identified a set of headline targets.

By 2030 our target is to:

• Replace or remove 1 out of every 4 current car trips in Oxfordshire

By 2040 our targets are to:

- Deliver a zero-carbon transport network
- Replace or remove 1 out of every 3 current car trips in Oxfordshire

By 2050 our target is to:

• Deliver a transport network that contributes to a climate positive future

How will the LTCP deliver the vision and targets?

The LTCP outlines our transport policies which will be used to influence and inform how we manage transport and the types of schemes we implement. These policies outline the new approaches and measures that we will be taking to make the vision and targets achievable.

Key ways we will achieve the targets include:

- Promoting walking and cycling.
- Investment in our strategic public transport networks and the provision of better and quicker bus and rail services.
- Improving multi-modal travel, including the development of mobility hubs.
- Improving road safety.
- Improving digital connectivity.
- Supporting transport innovations that will help us to make walking, cycling, public and shared transport more attractive.

What are the LTCP policies?

The LTCP policies are grouped according to policy focus area. The policy focus areas are:

- Walking and cycling
- Healthy place shaping
- Road safety
- Digital connectivity
- Public transport
- Environment, carbon and air quality
- Network, parking and congestion management
- Innovation
- Data
- Freight and logistics
- Regional connectivity
- Local connectivity

What are the key policies?

The LTCP policies all contain equal weight and a combination will be required to deliver our vision. However, the transport user hierarchy (policy 1), sets the direction

for the rest of the LTCP and clearly outlines the order in which we will consider different modes of transport in the policy development and scheme design process.

The transport user hierarchy makes it clear that in order to deliver our vision a new approach is required that prioritises walking and cycling, in conjunction with sustainable public transport for longer journeys. The transport user hierarchy puts this into practice.

Moving forward, Oxfordshire County Council will develop, assess and prioritise transport schemes and policies according to the following transport user hierarchy:

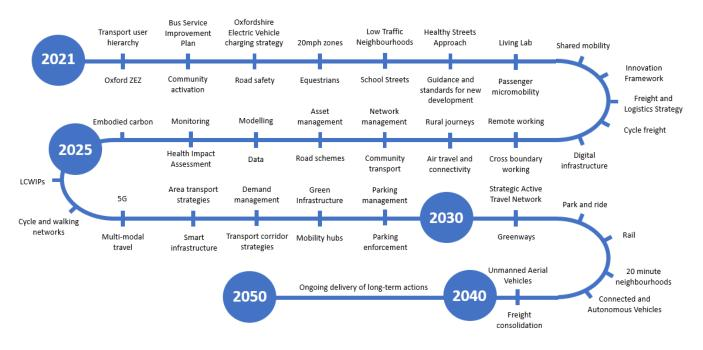
- Walking (including running and mobility aids)
- Cycling and riding (bicycles, non-standard cycles, e-bikes, cargo bikes, e-scooters and horse riding)
- Public transport (bus, scheduled coaches and rail)
- Shared vehicles (taxis, car clubs and carpooling)
- Motorcycles
- Other motorised modes

How will the LTCP be implemented?

The LTCP will be delivered in a number of ways. This includes: delivery of physical infrastructure and services, influencing development and changes to the council's decision making processes.

When will the LTCP be implemented?

The LTCP policies will be implemented between now and 2050. The diagram below shows a summary of when we anticipate each policy to be delivered. More detailed implementation plans for local areas will be developed as part of the area transport strategies.



How will delivery of the LTCP be funded?

Some of the policies identified in the LTCP will require funding to deliver. However, councils cannot fund these from reserves and are reliant on central government funding for most transport improvements. We will also work hard to identify alternative funding sources such as through the Oxfordshire Infrastructure Strategy.

Key potential funding sources are; funding bids, developer contributions, partnership working and demand management.

How will the LTCP be monitored?

The LTCP will be reviewed on an annual basis. In order to monitor the LTCP we have identified a set of key performance indicators (KPI's). We intend to publish annual monitoring reports to demonstrate progress on delivering the LTCP, progress made against the headline targets and performance against the KPI's.

Introduction

Background

Local Transport Plans (LTP) are statutory documents, required under the Transport Act 2008. They have recently been strengthened by the Department for Transport's Decarbonisation Plan.

The Decarbonisation Plan sets out a role for revitalised LTPs to set quantifiable targets in carbon reductions in transport for local areas. Guidance for designing sustainable transport solutions through LTPs will also be published and it is stated that this will be linked to funding for schemes.

We are calling our LTP the Local Transport and Connectivity Plan (LTCP), to better reflect our strategy both for digital infrastructure and for connecting the whole county. The LTCP covers the time period to 2050.

The local and regional policy context has changed significantly since the publication of our previous Local Transport Plan (LTP4) in 2016. The LTCP is an opportunity to develop a transport policy framework that reflects these changes.

It is also clear that our previous approaches to reducing car use in the county have not been successful. Attempts to manage traffic flow and accommodate other modes have been unsuccessful as the car remains the dominant mode of choice. This has created environments that are not welcoming places for people and negatively impact on biodiversity and air quality. The LTCP represents an opportunity to implement a new way of thinking.

Our approach

We have developed and consulted upon the LTCP in 3 stages. This process began in March 2020 and has allowed for ongoing public engagement at each stage of the project. We have therefore been able to refine proposals before inclusion in this document.

The stages of development that we have conducted are:

- Stage 1 Topic Paper Engagement
- Stage 2 Development of Vision Document
- Stage 3 Development of LTCP and supporting documents

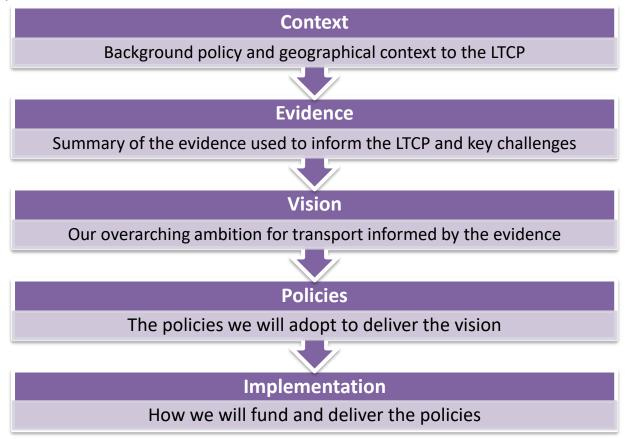
We have engaged with the public and key stakeholders on 2 occasions: topic paper engagement in March 2020 and the vision document consultation in February 2021. In total we received 1044 responses to the engagement exercises, both from individuals and organisations. Analysis of these responses has helped to shape the content of this document. Full engagement summaries for both consultations have been published and are available on the County Council website.

This document

The LTCP outlines all of the high level transport policies until 2050. It has been developed to support a range of functions and will be used be a variety of people. Therefore, there are sections that will not be relevant to everyone.

We recognise this and have attempted to make the document easy to navigate. A clear, high level summary of our key messages is provided in the executive summary. For those that are interested in further detail we suggest using the contents to navigate to the relevant section of the LTCP.

From this point, the document progresses through the following broad stages, starting with the high level context and progressing through to implementation of our policies:



Integrated Sustainability Appraisal

In support of the LTCP we commissioned the specialist consultants AECOM to conduct an Integrated Sustainability Appraisal (ISA). The ISA has been conducted in order to ensure that the LTCP protects the environment, human health and allows equal access for all residents.

The ISA has achieved this by subjecting the LTCP to a series of assessments. These assessments include a Strategic Environmental Assessment (SEA), Health Impact Assessment (HIA), Equalities Impact Assessment (EqIA), Community Safety Assessment (CSA) and Habitats Regulation Assessment (HRA). The full ISA report has been published alongside the LTCP and is also subject to public consultation.

The ISA will help to inform area transport strategy development, but separate environmental assessments will be required for each strategy. The exact process for this will be confirmed as part of the development process.

COVID-19

We recognise that the LTCP has been developed and published at an unprecedented time. We are continuing to deal with the impacts of the COVID-19 pandemic and some of the impacts on travel remain uncertain.

Whilst we must reflect on the short term impacts of COVID-19 on travel, it is important that we remember the need for a clear long term plan for transport in the county. The LTCP provides this long term plan and will help us to deliver a more sustainable, prosperous and healthier Oxfordshire.

Some of the impacts of COVID-19 on travel are uncertain, however there is much that we do know. We know that motor traffic flow has already returned to prepandemic levels and that most of these vehicles are polluting, negatively impacting on both our environment and human health.

Likewise, we know that walking and cycling delivers a range of health benefits and that 25% of adults and 42% of children in Oxfordshire do not meet physical activity recommendations. Encouraging the use sustainable transport modes therefore remains essential to support important benefits in public health, climate change, air quality and environmental protection.

The COVID-19 pandemic also provides us with an opportunity to continue to develop and shape different ways of communicating and working that reduce the need to travel.

There are some areas where levels of uncertainty remain such as the long term impacts on public transport and home working. In these cases, we will continue to monitor emerging data, adjusting our approach accordingly via annual reviews of the LTCP, as outlined later in this document.

Oxfordshire context

The county of Oxfordshire includes four district councils; Cherwell, South Oxfordshire, Vale of White Horse and West Oxfordshire, and the city council of Oxford who have local planning functions and Oxfordshire County Council who is the highways authority.

Neighbouring Oxfordshire's borders, the adjacent counties and immediate neighbouring local authorities include:

- Warwickshire Stratford-on-Avon District Council
- Northamptonshire West Northamptonshire Council
- Buckinghamshire Buckinghamshire Council
- Berkshire West Berkshire Council, Reading Borough Council and Wokingham Borough Council
- Wiltshire Swindon Borough Council and Wiltshire Council
- Gloucestershire Cotswold District Council

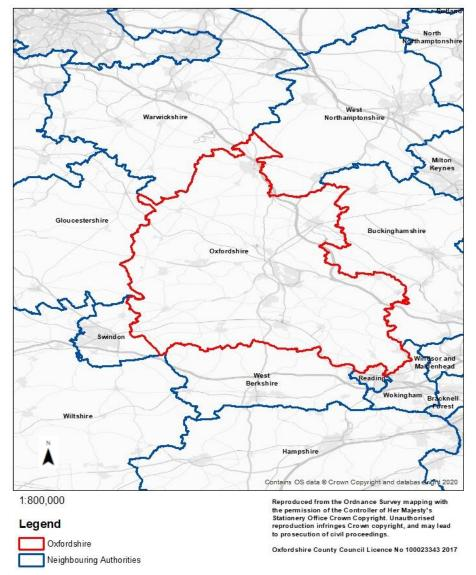


Figure 1 – Map of Oxfordshire and Neighbouring Authorities

Oxfordshire Fair Deal Alliance

Following the Oxfordshire County Council elections on 6 May 2021, a new political administration was formed: the Oxfordshire Fair Deal Alliance. The Fair Deal Alliance is a coalition between Liberal Democrat, Labour and Green Councillors.

The Fair Deal Alliance have identified 9 policy objectives which reflect the priorities of the alliance, the full list can be found on the <u>County Council website</u>. The LTCP builds on and incorporates these priorities. The LTCP will be key to delivering the following objectives:

- Tackling the climate emergency through rapid decarbonisation
- Prioritisation of wellbeing
- Increased investment in an inclusive, integrated, county-wide active and sustainable travel network fit for the 21st century to improve choice and reduce car journeys across the county.

Non-local authority groups in Oxfordshire and the South East region

Oxfordshire is also a part of several non-local authority groups and partnerships. These groups are part of the broader policy context and are central to our crossboundary and partnership working arrangements addressed later in the LTCP. The structures of current arrangements are summarised below.

Oxford to Cambridge Arc

The Oxford to Cambridge Arc (OxCam Arc or 'the Arc') has been identified by the Government as a <u>national economic priority</u>. The Arc is formed of five ceremonial counties: Oxfordshire, Northamptonshire, Buckinghamshire, Bedfordshire and Cambridgeshire. Development of the Arc work is currently being led by central government, with strong local input from the Arc leadership group.

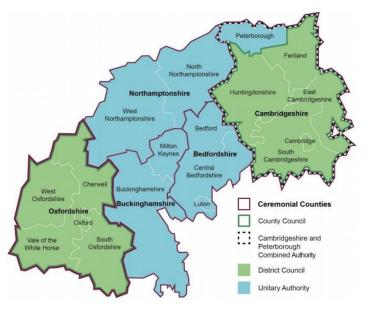


Figure 2 – OxCam Arc Geographical Area¹

¹ Ministry of Housing, Communities & Local Government: Planning for sustainable growth in the Oxford-Cambridge Arc: an introduction to the spatial framework

England's Economic Heartland

England's Economic Heartland (EEH) is a partnership authority group, which functions as a non-statutory sub-national transport body. It provides leadership on strategic transport infrastructure in support of the Arc.

EEH has expanded since forming in 2014 and now comprises of transport authorities across Swindon, Oxfordshire, Northamptonshire, Milton Keynes, Buckinghamshire, Bedford, Central Bedfordshire, Luton, Hertfordshire, Peterborough and Cambridgeshire.

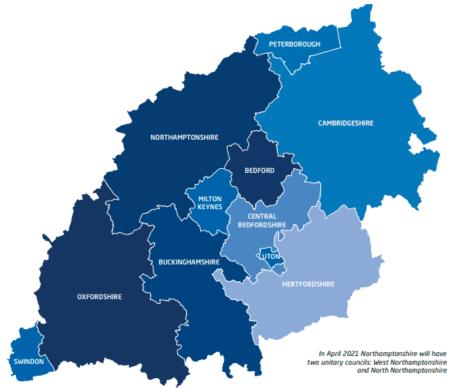


Figure 3 - England's Economic Heartland Geographical Area²

Transport for the South East

Transport for the South East is a sub-national transport body comprising 16 local authorities. The region covers Berkshire, Kent, Hampshire, the Isle of Wight, Surrey, East Sussex and West Sussex.

Transport for the South East published a transport strategy for the region in June 2020. Whilst not a member of Transport for the South East, Oxfordshire borders the region and so it is necessary to consider the proposals and potential impacts.

Other bordering bodies

In addition, Oxfordshire borders the sub-national transport bodies of Western Gateway and Midlands Connect. Again, whilst not a member of these groups, there are matters such as cross boundary transport movements that need careful consideration.

² EEH Transport Strategy

Policy context

It is important to recognise the policy context within which the LTCP sits. We highlighted in the introduction that this policy context has changed significantly since the publication of LTP4 in 2016. This section provides more detail about those strategies to outline the policy context and how they fit with the LTCP.

We recognise that this is not an exhaustive list, it does however highlight key policies at the national, subnational and local level. Further detail about these policies is summarised in the LTCP baseline report.

National

At the national level there are a range of policies that provide context for the LTCP and have set high level ambitions which the LTCP will contribute to delivery of:

- Local Transport Act 2008: Local Transport Plan's (LTP) are statutory documents required under the Transport Act 2008.
- **UK Industrial Strategy**: Aims to create an economy that boosts productivity and earning power throughout the UK. Two of the key challenges, Clean Growth and Future of Mobility, have strong links to the LTCP.
- **Transport Investment Strategy**: Provides context for the levels of funding available and the rationale behind government investment in transport.
- **Transport Decarbonisation Plan**: Sets out the government's commitments and the actions needed to decarbonise the entire transport system in the UK.
- **Gear Change**: Describes the vision to make England a great walking and cycling nation and sets out the actions required to deliver this.
- **Future of Mobility: Urban Strategy**: Outlines the government's approach to maximising the benefits from transport innovation in cities and towns.
- **Government's 25 year Environment Plan**: Sets out how the government will improve the environment.
- **National Bus Strategy:** Sets out the vision and opportunity to deliver better bus services for passengers across England. As required by the strategy, the county council entered into an enhanced partnership with Oxfordshire's bus operators in June 2021. We have also published our bus service improvement plan alongside the LTCP.
- **UK Carbon Budget**: The carbon budget sets the legally binding target to reduce emissions by 78% by 2035 compared to 1990 levels.

Sub-National and regional

As outlined in the previous chapter, Oxfordshire County Council is also a part of regional bodies and partnerships which outline further aspirations for the region:

- **EEH Transport Strategy**: EEH published a transport strategy for the region in February 2021. The strategy sets out that a step-change in approach is required to address the challenges our transport system already faces and to realise the region's economic potential and deliver sustainable growth.
- **OxCam Arc Spatial Framework**: In August 2021, the government started a public consultation seeking views on the first stage of the Oxford-Cambridge Arc Spatial Framework. This will have national planning and transport policy status, meaning it will carry significant weight in the planning process.

Local

At the local level, the LTCP supports and will inform a range of policies. It is important to ensure alignment so that we are working towards a common goal. Key strategies at the local level include:

- **Oxfordshire Strategic Vision**: The Oxfordshire Growth Board have developed a Strategic Vision for Oxfordshire to establish a common and shared ambition to guide the focus of plans, strategies and programmes.
- Local Plans: All of the Oxfordshire district councils have produced local plans which guide future development proposals to the 2030's.
- **Oxfordshire Plan 2050**: To support future growth, the district councils are working together to produce a Joint Statutory Spatial Plan known as 'the Oxfordshire Plan'. The Oxfordshire Plan will provide a strategic planning framework for Oxfordshire to 2050, setting out housing, employment and infrastructure needs.
- **Oxfordshire Infrastructure Strategy:** The Oxfordshire plan will be supported by the Oxfordshire Infrastructure Strategy (OxIS). OxIS provides a long-term framework to identify strategic infrastructure investment priorities.
- **Oxfordshire County Council Climate Action Framework**: Sets out the county council's plans to make itself a carbon neutral organisation by 2030, and to enable Oxfordshire as a whole to become zero-carbon by 2050.
- Local Industrial Strategy: Sets out an ambitious plan to build on Oxfordshire's strong foundations and world-leading assets, to deliver transformative growth which is clean and sustainable. The Oxfordshire Investment Plan and Economic Recovery Plan are key supporting strategies.
- Joint Health and Wellbeing Strategy: Sets out how the NHS, Local Government and Healthwatch will work together to improve resident's health and wellbeing.
- Oxfordshire Digital Infrastructure Strategy and Delivery Plan: Sets out our vision for Oxfordshire to be enabled with smart infrastructure and our strategy for achieving this.

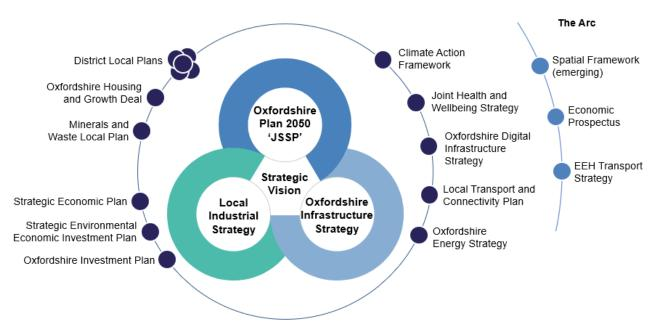


Figure 4 – Oxfordshire's strategic map

Evidence base

The LTCP has been informed by a wide-ranging evidence base. The evidence base has been developed using available data from local, regional and national sources.

Development of this evidence base has enabled us to understand past trends, the current situation and identify future challenges and opportunities. This understanding has informed the policies in the LTCP. The full evidence base and analysis can be found in the accompanying evidence base document.

We published a first version of the baseline report in support of the vison document in March 2020. We have updated the report to reflect feedback received and incorporate further evidence, however some sections remain unchanged.

The COVID-19 pandemic has had a significant impact on transport patterns and data collected in the last year. We have included this data where available and provided some analysis of it in the baseline report.

Whilst the evidence shows that Oxfordshire is in a good place for some things, there are also some significant challenges and areas where much more work is required. A summary of the key headlines is provided below:

- Since 1952 there has been a significant increase in car usage in the UK. This trend has been reflected in Oxfordshire, with vehicle miles increasing.
- Although bus usage in the county has increased overall since 2010, it has been declining since 2013/14.
- Rail usage has been increasing in the county and there are opportunities to further improve this.
- Whilst Oxfordshire is in a good starting place with regards to current walking and cycling levels, more still needs to be done to encourage usage.
- Road safety has improved but there have been some upward trends since 2018 and no level of casualties is acceptable.
- Transport is responsible for the largest proportion of greenhouse gas emissions in the county.
- How freight is moved is changing and Light Goods Vehicles (LGV) growth is projected to significantly increase.
- Oxfordshire has a rich and varied natural and historic environment, but certain habitats have been in decline in recent years.
- Oxfordshire has both urban and rural areas which will require different approaches.
- Oxfordshire has one of the UK's strongest economies, however housing and economic growth are placing strain on the existing transport network.
- Digital connectivity is good in Oxfordshire and can play a role in reducing travel demand. However, there is a need to expand full-fibre and gigabit broadband coverage.

The challenge

Oxfordshire's transport system affects all residents' lives. It plays a role in connecting our communities, supporting the 30,000 businesses in the county and enabling journeys for education, leisure and work.

There has also been a growing recognition of the way in which transport affects everyday experiences and health. The transport system and the options available shape how residents travel, how much physical activity they do and also how enjoyable everyday journeys are.

Therefore, it is vital that we create a plan for a transport system that will be resilient to different kinds of changes, addresses existing challenges, enables all residents to have a high quality of life and creates a healthy, sustainable county.

In order to achieve this, it is important to first identify the key transport challenges. These have been identified following the evidence base analysis. The key challenges were identified in the LTCP vision document and 60% of respondents agreed with them. We have since amended and updated them based on the feedback.

Decarbonisation

Greenhouse gas emissions from human activity are changing the Earth's climate in unprecedented ways, with some changes now irreversible³. In order to limit global warming to well below 2°C and pursue efforts to limit warming to 1.5°C, the UK government has made a legal commitment to deliver net-zero emissions by 2050.

Transport is responsible for the largest proportion of greenhouse gas emissions in the county (36%⁴). Therefore, there is an urgent need to decarbonise all forms of transport in the county. However, relying on zero-emission vehicles alone will not be enough. We must also increase the share of trips taken by walking, cycling, public and shared transport.

The private car

There has been a huge rise in car use across the UK since 1952. We have seen this national trend reflected within Oxfordshire with a 36% increase in vehicle miles since 1993⁵. In 2019, total vehicle miles driven in Oxfordshire passed 4 billion for the first time⁶. There will also be the challenge of providing the right infrastructure in the right places to support the move towards take up of zero-emission vehicles.

Whilst cars have increased personal mobility, they have negative impacts. For example, congestion is disrupting journeys and accommodating and managing vehicles in our towns and villages has created environments that have become less welcoming places for people. Encouraging a change in behaviour to tackle unnecessary private vehicle use and these impacts will be a significant challenge.

³ IPCC: AR6 Climate Change 2021: The Physical Science Basis

⁴ University of Oxford Transport Studies Unit: Pathways to a zero-carbon Oxfordshire ⁵ https://www.gov.uk/government/statistical-data-sets/road-traffic-statistics-tra

⁶ Census 2011

Future growth

Current forecasts are for over 85,000 new jobs and 100,000 new homes in the county between 2011 and 2031. Such growth will have a significant impact on our transport network, with an increasing number of people and goods needing to use it. Given the scale of growth, more radical solutions are needed to transform transport in Oxfordshire.

Connectivity

Whilst Oxfordshire has good public transport connectivity along certain corridors, there are notable areas that suffer from poor connectivity. Poor public transport connectivity and reliability is a particular issue in rural areas.

Another key area is the need to improve walking and cycling connectivity within towns and between towns, villages, transport hubs and workplaces to enable more journeys by these modes. There is also a need to better manage movement of freight and goods, both in rural and more urban areas.

There is also a need to improve other forms of connectivity such as digital connectivity, particularly full fibre connectivity. This will to help reduce the need to travel and provide residents with the ability to work, shop and access services such as GP appointments from home.

Wider challenges

Transport is also critical to addressing wider challenges, notably public health, inequalities, air quality and road safety. Addressing private car use is central to this as cars are having negative impacts on public health through air pollution and physical inactivity, particularly affecting areas of deprivation around the county.

Vision and themes

Following the evidence base analysis and identification of key challenges we developed a transport vision. The vision was also informed by the topic engagement activity and through engagement with stakeholders.

We have developed a transport vision to set out the overarching direction for transport in Oxfordshire. The vision outlines a clear long-term ambition for transport in the county and underpins the policies in this document. The vision also ensures that we both take account of, and inform, wider strategy development.

In support of the draft vision we have identified five proposed key themes. These are the specific areas we are seeking to transform through implementation of the vision. We have also identified the outcomes we hope to deliver for each key theme.

The vision and key themes help provide structure and consistency throughout the LTCP and its supporting strategies. They ensure that all policies and schemes are aligned and working towards delivering the same outcome.

We included the draft vision and key themes in our LTCP vision document. We consulted on the LTCP vision document between 16 February 2021 and 29 March 2021. Overall, 68% of respondents agreed with the vision and 77% agreed with the key themes (33% strongly agree, 44% tend to agree). More detailed analysis of the responses can be found in the vision document engagement summary report.

Based on this feedback, we believe that overall, there is support for our vision and key themes. We have made some amendments to the vision, key themes and policy focus areas to reflect the comments received. The updated vision and key themes are outlined in the following sections.

Vision

"Our Local Transport Plan Vision is for a zero-carbon Oxfordshire transport system that enables all parts of the county to thrive.

Our transport system will enable the county to be one of the world's leading innovation economies, whilst supporting clean growth, tackling inequality and protecting our natural and historic environment. It will also be better for health, wellbeing, social inclusivity and education.

Our plan sets out to achieve this by reducing the need to travel and discouraging unnecessary individual private vehicle use through making walking, cycling, public and shared transport the natural first choice."

Key themes



Outcome: Sustainable communities that are resilient to climate change, enhance the natural environment, improve biodiversity and are supported by our zerocarbon transport network.



Health

Outcome: Improved health and wellbeing and reduced health inequalities enabled through active and healthy lifestyle and inclusive, safe and resilient communities.



Place shaping

Outcome: Sustainable and resilient communities which provide healthy places for people and a high-quality environment capitalising upon the exceptional quality of life, vibrant economy and dynamic communities of our county.



Productivity

Outcome: A world leading business base that is sustainable, has created new jobs, products and careers for all communities and is supported by an effective, zero-carbon transport network.



Connectivity

Outcome: Communities are digitally connected, innovative technologies are supported and there is improved connectivity and mobility, across the county, enabling greater choice and seamless interchange between sustainable modes.

Headline targets

In order to track delivery of the vision and key themes we have identified some headline targets. These will help us to quantify progress made on delivering the vision and ensure that we are on track to deliver the vision.

Monitoring of the LTCP is explained in more detail later in the LTCP. In summary, we will publish annual monitoring reports to demonstrate progress on delivering the LTCP and progress made against the headline targets. This will include some more detailed analysis against Key Performance Indicators.

Headline targets

By 2030 our target is to:

• Replace or remove 1 out of every 4 current car trips in Oxfordshire

By 2040 our targets are to:

- Deliver a zero-carbon transport network
- Replace or remove 1 out of every 3 current car trips in Oxfordshire

By 2050 our target is to:

• Deliver a transport network that contributes to a climate positive future

Our targets recognise that the car will still be a part of Oxfordshire's transport system. However, we know that there are many opportunities to reduce the number and length of car journeys made. This is critical to address the climate emergency and issues such as congestion, physical inactivity and poor air quality.

The policies in the following chapters outline the approaches and measures we will be taking to make these targets achievable. Key ways we will achieve the targets include:

- Promoting walking and cycling through new and upgraded physical infrastructure and community activation measures.
- Investment in our strategic public transport networks and the provision of better and quicker bus and rail services.

- Improving multi-modal travel, including the development of mobility hubs where people can easily change between different forms of transport, so that not all of a longer trip is made by car.
- Improving road safety to create safe and attractive infrastructure for vulnerable road users, including people walking and cycling.
- Improving digital connectivity to support remote working and digital access to services.
- Supporting transport innovations that will help us to make walking, cycling, public and shared transport more attractive.

However, it is important to recognise that these measures alone are unlikely to be enough. Therefore, if we are to truly achieve these targets some measures will be required that make private car use less attractive.

Supporting targets

In support of the headline targets, we plan to develop further targets for individual transport modes as part of the relevant supporting strategies. These will provide more detail about how we will achieve the headline targets.

The first supporting targets have been developed for cycling as part of the Active and Healthy Travel Strategy (AHTS). These targets are summarised below with further detail available in the AHTS. Additional supporting strategies and targets will be developed over the next year.

County-wide cycling target

By 2031 our target is to:

 Increase the number of cycle trips in Oxfordshire from 600,000 to 1 million cycle trips per week.

Town and district cycle targets

Targets and monitoring will be set for each LCWIP town and for each district in support of the county-wide target. Our existing and interim targets for LCWIP towns and districts are to increase the number of cycle trips per week from:

- 300,000 to 450,000 in Oxford (LCWIP target).
- 20,000 to 60,000 in Bicester (LCWIP target).
- 55,000 to 100,000 in the rest of Cherwell (interim target).
- 50,000 to 100,000 in West Oxfordshire (interim target).
- 75,000 to 150,000 in the Vale of White Horse (interim target).
- 75,000 to 150,000 in South Oxfordshire (interim target).

Policies

The following chapter addresses the key challenge of decarbonisation in more detail. This is in line with the new requirements for LTP's to highlight how the issue is being tackled, as outlined in the Transport Decarbonisation Plan.

The subsequent chapters of the LTCP outline our transport policies. These will be used to influence and inform how we manage transport and deliver the vision. The policies are grouped according to policy focus areas which were identified in support of the key themes and included in the LTCP vision consultation.

Decarbonisation

Decarbonisation is a key overriding challenge that the LTCP seeks to address. In line with guidance from the government's Transport Decarbonisation Plan, we have provided background information and more detail about our approach to decarbonisation in this chapter.

Climate Change

Climate change is the large-scale, long-term shift in the planet's weather patterns and average temperatures. Climate change has meant that since the 1800's the average global temperature has risen by around $1^{\circ}C^{7}$.

Climate change is primarily caused by the greenhouse effect. This is where greenhouse gases such as carbon dioxide are released into the atmosphere by humans. This creates a 'blanket' which means some infrared radiation cannot escape the earth's atmosphere. Instead, it is absorbed and goes back down to earth, causing the surface to heat.

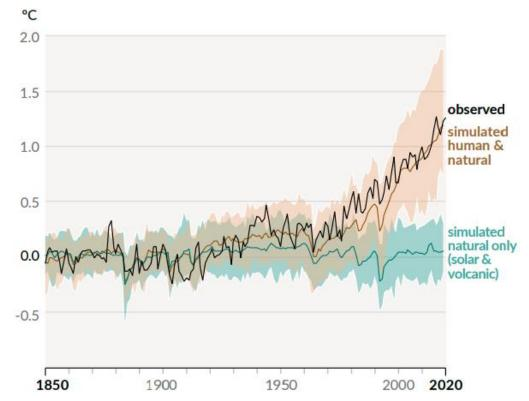


Figure 5 - Change in global surface temperature (annual average) as observed and simulated using human & natural and only natural factors⁸

The impacts of human induced climate change affect the climate system, ecosystems and people. Evidence of observed changes in extremes such as heatwaves, heavy precipitation, droughts, and tropical cyclones, and their attribution to human influence, has strengthened over the last 8 years⁹.

⁷ Met Office

⁸ IPCC: AR6 Climate Change 2021: The Physical Science Basis

⁹ IPCC: AR6 Climate Change 2021: The Physical Science Basis

In order to tackle climate change, 196 countries signed the Paris Agreement in December 2015. The agreement goal is to limit global warming to well below 2°C, preferably to 1.5°C, compared to pre-industrial levels¹⁰.

UK Government

Building on the Paris Agreement, the UK government passed a net-zero emission law in 2019. This target will require the UK to bring all greenhouse gas emissions to net zero by 2050. This will end the UK's contribution to global warming.

Transport is now responsible for the largest proportion of UK greenhouse gas emissions. In 2019 transport was responsible for 27% of total UK greenhouse gas emissions, with road transport responsible for 91% of transport emissions. Within this passenger cars produce 55% of road transport emissions¹¹.

Decarbonising transport is therefore a critical part of reaching net-zero emissions and addressing climate change. In order to set out how this will be achieved, the government published the Transport Decarbonisation Plan in July 2021.

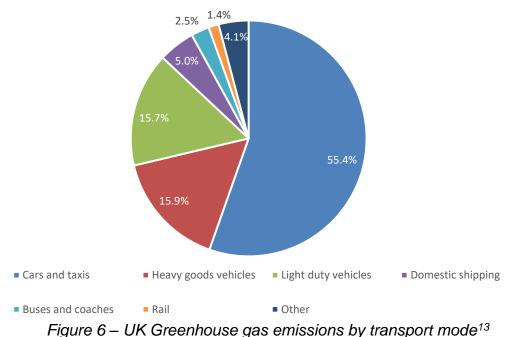


Figure 0 – OK Greenhouse gas emissions by transport m

Transport Decarbonisation Plan

The Transport Decarbonisation Plan reiterates commitments to end the sale of new petrol and diesel cars by 2030 and proposes ending the sale of non-zero emission HGVs by 2040. It also highlights the need to make better use of road space and encourage more trips by walking, cycling and public transport.

¹⁰ United Nations Climate Change: The Paris Agreement

¹¹ UK Government: Transport Decarbonisation Plan

¹² UK Government: Transport Decarbonisation Plan

As highlighted earlier, the document sets out a role for LTPs. It is suggested that for future local transport funding, LTPs will need to demonstrate how local areas will reduce emissions through a portfolio of transport investments.

Oxfordshire Climate Action Framework

In recognition of climate change, all Oxfordshire authorities have declared a climate emergency. Following our declaration, Oxfordshire County Council adopted a Climate Action Framework

The framework commits us to operating at net-zero carbon by 2030 and enabling a zero-carbon Oxfordshire by 2050. The LTCP will be essential to delivering these commitments and outlines in more detail how transport will contribute.

Pathways to a zero carbon Oxfordshire

Further local context to climate change and decarbonisation is provided by the University of Oxford's Environmental Change Institute (ECI) Pathways to a zero carbon Oxfordshire report.

The report outlines different potential pathways to achieving a zero carbon economy in Oxfordshire by 2050. The most ambitious of these, the 'Oxfordshire Leading the Way' scenario has been identified as the preferred route for the county to follow.

In this scenario, Oxfordshire goes further and faster than other areas of the UK in achieving zero carbon emissions¹³. The LTCP builds on the recommendations in this scenario and will be key to delivering it.

Oxfordshire Leading the Way Scenario

This scenario is driven by high levels of public support for local action and strong policy, as well as lifestyle change amongst householders and communities. In terms of transport the following key features are identified:

- Energy demand associated with transport falls as Oxfordshire residents incorporate walking and cycling into their daily routines.
- More amenities are provided locally, and businesses support remote working.
- Reduced car-usage is also driven by extensive pedestrianisation measures, workplace charging levies, the proliferation of low traffic and higher density neighbourhoods, and the expansion of shared transport options.
- Vehicle electrification occurs more rapidly than in other scenarios, and sharing business models, are pioneered in Oxfordshire.
- Freight consolidation centres and other localised warehousing and production enable low carbon local delivery of goods throughout urban areas.

Our approach to decarbonisation

This section has highlighted that it is essential for us to outline a clear plan for the decarbonisation of transport in Oxfordshire. Recognising the need for rapid reductions in greenhouse gases in this decade, the LTCP aims for a zero-carbon Oxfordshire transport system by 2040.

¹³ University of Oxford Transport Studies Unit: Pathways to a zero-carbon Oxfordshire

We recognise that achieving this target will be challenging. It will require technical innovation, bold policy decisions and widespread behaviour change. However, the benefits are significant.

Delivering this target will ensure that Oxfordshire plays its part in tackling climate change. By leading the way, we will help others to get there quicker and will create opportunities for Oxfordshire based enterprises. Decarbonisation will also deliver wider benefits to biodiversity and people's health and wellbeing in Oxfordshire.

Our approach to decarbonisation, is primarily by seeking to reduce unnecessary private vehicle use and increasing the proportion of trips made by walking, cycling, public and shared transport.

The policies in the following chapters outline our approach for doing this. We have also outlined policies to support the uptake of zero-emission vehicles, encourage home working and support alternative modes for the movement of goods.

These policies build on the features identified in the Pathways to a Zero Carbon Oxfordshire report. We have summarised how the policies align with our key themes and which will contribute to decarbonisation in the table below.

Policy	Environment	Health	Place Shaping	Productivity	Connectivity	Decarbonisation
	Walking and cycling					
Transport user hierarchy						
Cycling and walking network						
LCWIPs						
Strategic Active Travel Network						
Greenways						
Community activation						
		Healthy p	place shaping			
Healthy Streets Approach						
Health Impact Assessment						
Guidance and standards for new developments						
Low Traffic Neighbourhoods						
20-minute neighbourhoods						
School Streets						
		Roa	d safety			
Road safety						
20mph zones						
Equestrians						
Public transport						
Bus strategy						
Community transport						
Park and Ride						
Rail						

Air travel and connectivity						
Multi-modal travel						
Mobility Hubs						
Digital connectivity						
Digital infrastructure						
5G						
Remote Working						
	Env	vironment. ca	rbon and air qua	litv		
Embodied carbon						
Clean air / Zero Emission Zones						
Zero emission vehicles						
Green Infrastructure						
	Netv	vork and con	gestion managen	nent		
Network management						
Asset management						
Parking management						
Parking enforcement						
Demand management						
Road schemes						
Smart infrastructure						
		Inno	ovation			
Passenger micromobility						
Shared mobility						
Connected and Autonomous Vehicles						
Unmanned Aerial Vehicles						
Living Lab						
Innovation framework						
		[Data			
Data						
Modelling						
Monitoring						
Freight and logistics						
Freight and logistics strategy						
Freight consolidation						
Cycle freight						
Regional connectivity and cross boundary working						
Regional connectivity and cross boundary working						
Local connectivity						
Area transport strategies						
Transport corridor strategies						
Rural journeys						

Walking and cycling

Encouraging increased levels of walking and cycling will be central to delivering our vision for travel in Oxfordshire. More people choosing to walk and cycle will improve the mental and physical health of Oxfordshire's residents and make Oxfordshire's streets more welcoming, safe and relaxing places.

Increasing walking and cycling will be a key part of reducing private car usage. Reduced private car usage is essential to achieving our ambition for a zero-carbon transport network and it will help to improve air quality, address climate change and tackle associated health and inequality issues.

This chapter outlines the high level policies that will help us to deliver increased walking and cycling. More detail about how these will be achieved can be found in the Active and Healthy Travel Strategy which has been published alongside the LTCP.

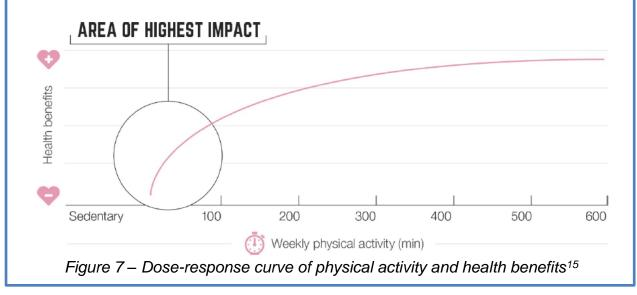
Physical activity explainer

Physical activity guidelines

Evidence now demonstrates that there is no minimum amount of physical activity required to achieve some health benefits. However, it is recommended that:

- Children and young people should do physical activity for an average of at least 60 minutes per day across the week.
- Adults should accumulate at least 150 minutes of physical activity each week.

In general, the more time spent being physically active, the greater the health benefits. However, the gains are especially significant for those currently doing the lowest levels of activity (fewer than 30 minutes per week)¹⁴.



¹⁴ UK Chief Medical Officers' Physical Activity Guidelines 2019

¹⁵ UK Chief Medical Officers' Physical Activity Guidelines 2019

Current physical activity levels

Inactivity is the fourth largest cause of disease and disability, and directly contributes to one in six deaths in the UK¹⁶. This makes it as dangerous as smoking¹⁷.


In Oxfordshire, 72.5% of adults meet physical activity recommendations, higher than the national average¹⁸. Despite this 3 out of 10 adults are still not meeting the recommendations. There are also significant variations across the county.

In Oxfordshire 52.4% of children meet the 60 minute per day recommendation compared to 46.8% nationally. However, this figure is still only just over 50% and means approximately 42,100 children are not getting enough physical activity.

Benefits of physical activity

In children, regular physical activity is associated with improved learning and attainment, better mental health and cardiovascular fitness¹⁹. It also reduces sickness absence and can reduce crime and anti-social behaviour²⁰.

In adults, there is strong evidence to demonstrate that physical activity can help to protect from a range of chronic conditions including coronary heart disease, obesity, type 2 diabetes, Alzheimer's and social isolation²¹. Physical activity has also been shown to improve mental health²². Those who walk for more than 8.6 minutes per day are 33% more likely to report better mental health²³.



Moderate or strong evidence for health benefit

¹⁶ Everybody Active, Every Day, Public Health England, (2014) -https://www.gov.uk/government/uploads/system/uploads/attachment_data/ file/366112/Framework_23_Oct.pdf

¹⁷ Steps to solving inactivity, UKactive, www.ukactive.com, 2014

¹⁸ Public Health England Profiles

¹⁹ UK Chief Medical Officers' Physical Activity Guidelines 2019

²⁰ Everybody Active Every Day (2014), Public Health England,

²¹ UK Chief Medical Officers' Physical Activity Guidelines 2019

²² Journal of Environmental Planning and Management. Pretty, J. Peacock, J. Hine, R. Sellens, M. South, N & Griffin, M. (2007) Green Exercise In The UK Countryside: Effects On Health And Psychological Well-Being, and Implications For Policy And Planning.

²³ Making the case for investment in the walking environment: A review of the evidence, by Danielle Sinnett, Katie Williams, Kiron Chatterjee and Nick Cavill. 2011. UWE

²⁴ UK Chief Medical Officers' Physical Activity Guidelines 2019

Transport user hierarchy

In order to deliver these benefits a new approach is required that prioritises walking and cycling. We will put this approach into practice through our transport user hierarchy. The transport user hierarchy translates our vision into policy and sets the direction for the rest of the LTCP.

The hierarchy clearly outlines the order in which we will consider different modes of transport in policy development and scheme design. It identifies that our priority is to enable and encourage walking, cycling, public and shared transport use.

Why is this policy needed?

The hierarchy recognises that private cars will still play a role in Oxfordshire's future transport network. The hierarchy does not mean that every future scheme will be in relation to walking, cycling or public transport.

Instead, it recognises that many existing streets have been designed around the private car which create environments that are not welcoming for people and do not support a variety of travel modes.

It is therefore important that future schemes consider other modes of travel first to help reduce the private car's dominance and develop a more balanced transport system. It will also ensure that we consider human health and well-being first, creating attractive environments for people to walk, cycle and spend time in.

We also recognise that the hierarchy is a simplification and different modes will be more appropriate in certain locations. These more localised decisions will be taken through the area transport strategies. The hierarchy provides us with a clear, agreed position to help with that process.

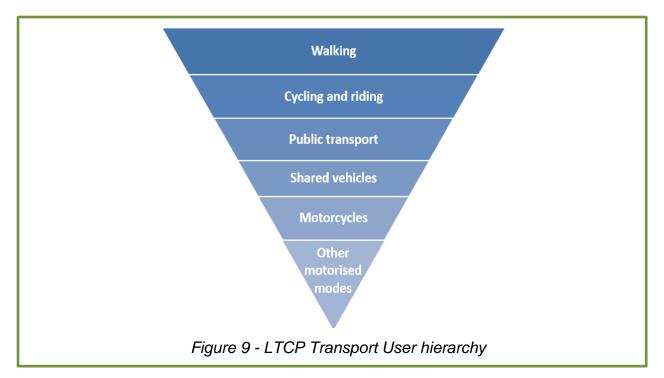
What are the benefits to people in Oxfordshire?

Prioritising alternatives to the private car will be essential to deliver an effective zerocarbon transport network. The hierarchy will also help create environments that encourage people to walk and cycle, thereby improving air quality, reducing noise and delivering the benefits related to physical activity.

Application of the transport user hierarchy will deliver a more balanced and effective transport network that provides for a greater range of travel modes and accessibility needs. This will enable all residents to have more choice and easier interchange between sustainable modes, making every day journeys more convenient.

Policy 1 – Oxfordshire County Council will develop, assess and prioritise transport schemes and policies according to the following transport user hierarchy:

- Walking (including running and mobility aids)
- Cycling and riding (bicycles, non-standard cycles, e-bikes, cargo bikes, e-scooters and horse riding)
- Public transport (bus, scheduled coach and rail)
- Shared vehicles (taxis, car clubs and carpooling)
- Motorcycles
- Other motorised modes



Cycle and walking networks

In order to support this hierarchy and prioritise walking and cycling we will create plans for improved infrastructure across the county. Comprehensive cycle and walking networks are fundamental to successfully increasing their usage.

A network is a collection of strategic routes that go from node to node and link to each other. What this creates is town-wide connectivity. Generally walking and cycling routes will overlap but the infrastructure for each mode is in most cases significantly different.

For instance, when people are walking, they legally have exclusive right to use footways. When people are cycling there is the need to choose between several options – the road carriageway or some form of cycle path.

The scale of the network is also significantly different. Walking journeys are typically under 1 mile (20 minute journeys), whereas the equivalent 20 minute journey by bicycle is nearly 5 miles, so a cycle network will cover around 25 times the area of a walking network.

When developing these networks cycling, walking and environmental groups will be key partners. These groups can help to identify new routes, suggest improvements, critique designs and publicise surveys and new routes.

In order to facilitate a good working relationship with these stakeholders, we have signed up to co-production in developing new schemes. Co-production involves the equal exchange of ideas to understand different priorities and problems. Why is this policy needed?

There is convincing evidence from the Netherlands and UK that good quality cycle networks have an impact on increasing cycling. Cycle routes in the network should be easily accessible from every local neighbourhood in a town and lead to significant destinations, such as work, shopping, education or leisure.

Each cycle route should be coherent from start to finish, which means that it is continuous without a break and consistent in the type of infrastructure and the experience of the person cycling.

The first major challenge for providing walking networks is having destinations within each walking distance. This ties in with the 20-minute neighbourhood concept, outlined in policies 16 and 17.

Quality Pedestrian Corridors (QPCs) aim to provide continuous level footways from start to finish on the core most important strategic walking routes. In QPCs, footways and priority for people walking is extended across all side roads by side road entry treatments (SRETs). Good quality and convenient crossings of main roads on desire lines and at junctions are another crucial element of creating a walking network.

Committing to co-produce these networks will ensure that designs are shared at an early stage for critique and input from local groups. It will also help to better publicise surveys and new routes.

What are the benefits to people in Oxfordshire?

Comprehensive walking and cycling networks will give all residents an opportunity and an incentive to cycle and walk. By providing attractive strategic local routes that link every neighbourhood to nearby destinations, people of all ages and all abilities will be encouraged to make more local journeys on foot or by cycle.

QPCs will particularly benefit more vulnerable residents, such as children and those who use wheelchairs, sticks, buggies, pushchairs or have sight impairments.

An important benefit of a good quality cycle network is that it significantly widens residents' choice and ability to conveniently reach services and destinations. This supports those unable to afford a car and typically makes the whole town accessible.

Policy 2 – Oxfordshire County Council will develop comprehensive walking and cycling networks that are attractive to the preferences and abilities of all residents in all towns. All new walking and cycling schemes will be designed according to the updated Oxfordshire Cycle Design Standards (to be published in 2022).

Policy 3 – Oxfordshire County Council will seek to ensure that all new developments include a connected attractive network for when people are walking and cycling within the development and that the internal routes connect easily and conveniently to the local comprehensive cycle and walking network.

Policy 4 – Oxfordshire County Council will work closely with stakeholders using coproduction methods when developing and improving cycle and walking networks from inception to delivery.

Local Cycling and Walking Infrastructure Plans

In order to develop these networks, we recognise that there are different requirements for different towns and that they should be informed by tailored, evidence led plans. We will therefore develop Local Cycling and Walking Infrastructure Plans (LCWIPs).

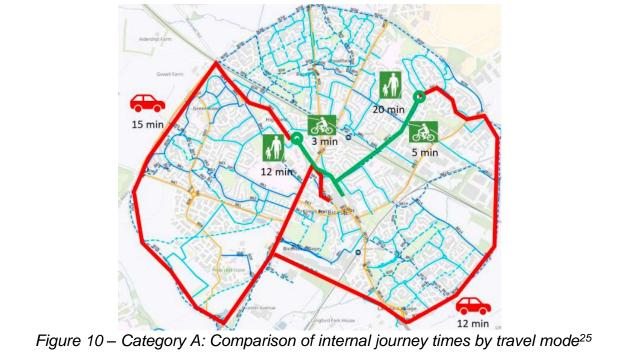
LCWIPs are strategic policy documents that identify improvements to walking and cycling infrastructure at the local level. They enable a long-term approach (normally over a 10-year period) to prioritising interventions, with the aim of developing coherent, safe and attractive networks for walking and cycling.

LCWIPs will be rolled out in those towns with higher populations, which include large employment and retail sites or where significant new developments are planned. Oxfordshire County Council has already developed LCWIPs for Oxford and Bicester, with others (Kidlington, Banbury, Abingdon, Didcot and Witney) programmed for development.

Case study – Bicester LCWIP

The <u>Bicester LCWIP</u> was approved in September 2020. The document sets out a programme of measures to improve cycling and walking in support of the LTCP and Cherwell Local Plan policies. It identifies targets for at least a 200% increase in cycling and 50% increase in walking for trips within Bicester from 2020 to 2031.

The Bicester LCWIP sets out different scheme options that could be applied over the 10 year timescale of the plan. The most ambitious of these, category A, proposes that to go from one area to another residential area or to the town centre, cars would return to the ring road and enter the other area from the ring road. The map below shows a comparison of internal journey times by travel mode in this situation.



²⁵ Bicester LCWIP

LCWIPs will plan improvements to existing walking and cycling infrastructure and link in with new development proposals and the Oxfordshire Strategic Active Travel Network.

The cycle and walking networks will be embedded in wider transport schemes and designed according to Oxfordshire cycling and walking design standards. For cycling, these standards will be based on Government guidance LTN 1/20 and support Government policy document "Gear Change".

Why is this policy needed?

LCWIPs are set out in the Government's Cycling and Walking Investment Strategy as a key tool to enable sustained investment in cycling and walking infrastructure. In 2020, Government updated cycling guidance in LTN 1/20 and Gear Change.

The Government has indicated that access to Government funding for walking and cycling infrastructure will be increasingly dependent on local authorities having adopted LCWIPs for their main towns with routes designed in line with LTN 1/20 standards.

LCWIPs enable a structured and coherent approach to cycling and walking as modes of travel. This allows Oxfordshire County Council to prioritise those interventions that are most effective in increasing the number of trips made on foot or by bike and deliver schemes that offer the most value for money.

What are the benefits to people in Oxfordshire?

LCWIPs will provide Oxfordshire residents with opportunities to walk and cycle along routes designed for their comfort, directness and safety. This will help facilitate a shift from private cars to walking and cycling and deliver the associated benefits.

Encouraging more travel to town centres without congestion or the need for extra parking, can also help reinvigorate local town centres in terms of retail and social exchange.

Policy 5 – Oxfordshire County Council will develop Local Cycling and Walking Infrastructure Plans (LCWIPs) for all main urban settlements (over 10,000 inhabitants) across the county by 2025, according to national guidance and best practice with the aim of increasing walking and cycling activity.

Policy 6 – Oxfordshire County Council will implement local cycling and walking networks in line with LCWIP proposals as funding opportunities arise to achieve a step change in the use of cycling and walking in line with local and national targets.

Strategic Active Travel Network

We recognise that the largest potential for increasing walking and cycling activity is in and around large population centres, which are covered by the LCWIPs. Longer commutes by walking and cycling are less frequent but can be stimulated by better network connectivity, improved infrastructure, new technology (particularly electric bikes (e-bikes) and electric scooters (e-scooters)) and more convenient interchanges with other travel modes. The Strategic Active Travel Network (SATN) is a project aimed at providing a countywide approach to walking and cycling connectivity. It will identify key existing and potential routes for walking and cycling between main destinations or corridors and prioritise interventions to such routes.

The SATN will enhance the potential of inter-town routes, while also providing a strategic approach to walking and cycling in small and dispersed settlements in rural areas. It will be focused on facilitating regular commuting while acknowledging that parts of the network can also be important leisure routes.

From a strategic perspective, the SATN will cover the space between different LCWIPs and ensure they are coherent. It will build on existing regional projects (such as the Science Vale Active Travel Network and Oxford Greenways project) and will also tie in with local sections of the National Cycle Network.

Why is this policy needed?

A county-wide approach to walking and cycling infrastructure is needed in order to provide good, consistent interventions to all. The SATN will provide context to local or district-based interventions and ensure that there is coherence between them. It will also serve as a roadmap for planning improvements in the more rural areas of the county.

What are the benefits to people in Oxfordshire?

The development of the SATN will expand the opportunities to walk and cycle between towns, villages and key corridors in Oxfordshire. This improved connectivity will contribute to encouraging walking and cycling and delivery of our vision.

Policy 7 – Oxfordshire County Council will develop a Strategic Active Travel Network in order to identify key routes for walking and cycling between destinations across the county and prioritise interventions to existing and new infrastructure.

Policy 8 – Oxfordshire County Council will identify and support all opportunities to develop and link up the Strategic Active Travel Network in new planning proposals, rural and major roadworks and road schemes.

Greenways

There are also existing off-road networks that could be developed to support the uptake of walking and cycling. There are hundreds of kilometres of Public Rights of Way (PRoW) throughout Oxfordshire that have the potential for transformation into high quality multi-user routes.

In addition, there are unsurfaced roads, disused railway and canal corridors, and other tracks that, if better linked, improved and managed with these PRoW, could provide a set of high quality Oxfordshire Greenways. These Greenways could be used by a range of residents and visitors for active recreation, social use and travel whilst also providing benefits for habitats, landscape character and wildlife.

Case study - The Icknield Greenway

Route 1 of the Science Vale Cycle Network, between Wantage and Harwell was completed in April 2021. The Icknield Greenway is the first new Greenway for Oxfordshire and provides a leisure commuting focused route using new, upgraded and improved public rights of way and quiet roads.

The route balances cycle, walking and horse-riding needs alongside farming and land-managing on a robust and well-managed path in the setting of an Area of Outstanding Natural Beauty. The route is now being enjoyed by families and cycle commuters of all abilities and types of bike, as well as walkers, runners and equestrians.



Figure 11 – The Icknield Greenway

Why is this policy needed?

In line with the aims of the Oxfordshire Rights of Way Improvement Plan, the development of Oxfordshire Greenways will provide routes for active leisure routes.

Families with younger children, people with disabilities and those who need easier access, horse riders and carriage drivers, and those people less confident in using bicycles on roads will especially benefit from shared spaces away from the noise, pollution and speed of motor vehicles.

What are the benefits to people in Oxfordshire?

Oxfordshire Greenways would be free to use and could play an important role in giving opportunities for outdoor physical and social activity for non-motorised users on routes that are more attractive to inexperienced people or those that need to be assured of a certain standard of accessibility.

They would also help to contribute to reduced private car usage, support economic sustainability in the county and can be designed and managed to provide and improve habitats, biodiversity and landscapes.

Policy 9 – Oxfordshire County Council will develop a number of Greenways across the county providing leisure commuting routes for people walking, cycling and equestrians. Priority will be given to routes that benefit communities and that have a deliverable route.

Community activation

The combination of measures outlined previously will help to improve walking and cycling infrastructure across the county. However, we recognise that just providing infrastructure is not enough to ensure that people derive the health and wellbeing benefits such infrastructure offers.

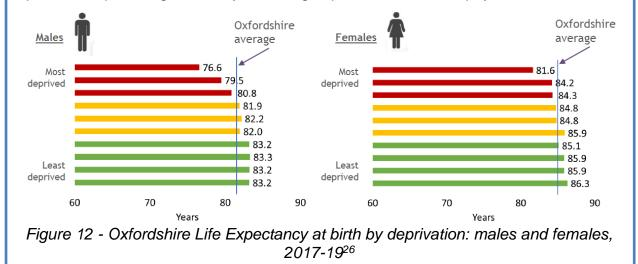
Community activation, together with improving the built environment and developing prevention focused models of care, are the three core elements of healthy place shaping.

Health inequalities explainer

The economic and health impacts of the COVID-19 pandemic have exacerbated the existing health inequalities in Oxfordshire. Although the county is generally affluent, 16 areas out of 407 are in the 20% most deprived areas nationally.

People in these areas experience significantly worse health and wellbeing and shorter healthy life expectancy. COVID-19 has had a disproportionate impact on them, with mortality rates in the most deprived areas more than double those in the least deprived areas of the county.

The pandemic has also increased levels of social isolation and loneliness and reduced levels of physical activity where there has been poor access to green spaces and public rights of way, resulting in poorer mental and physical health.



Working with community groups and voluntary organisations to activate people who are less active, more isolated, and who experience greater barriers to enjoying a healthy lifestyle is needed in order to reduce health inequalities in Oxfordshire.

Community activation is the process of enabling people to obtain the health and wellbeing benefits of assets in their local community, both hard assets such as parks and soft assets such as local community groups which offer social interaction.

²⁶ Oxfordshire Health and Wellbeing Joint Strategic Needs Assessment 2020

Community activation aims to create and activate places within local communities that increase access to opportunities for physical activity and social connection. It particularly focuses on working with local community groups to engage residents who may experience greater barriers to enjoying a healthy lifestyle.

Why is this policy needed?

New or improved, walking and cycling infrastructure has the potential to reduce health inequalities, but community activation is required to realise these benefits.

This involves co-production of initiatives with local community groups, such as local walking groups, to reach people who are inactive and address their barriers to more walking and cycling.

Such engagement can identify common barriers to cycling such as lack of bike parking and fears of cycle theft that need to be addressed to encourage people to walk or cycle more. It can also develop local solutions such as the provision of bike libraries, free Dr Bike repairs for low income families, family based cycle training, and walking buddy schemes.

What are the benefits to people in Oxfordshire?

Community activation will help to maximise that number of residents using walking and cycling routes and benefiting from the health improvements of being more physically active and the opportunities for social interaction.

Policy 10 – Oxfordshire County Council will ensure that improvements to cycling and walking networks and access to green infrastructure are supported by community activation measures that enable the whole community and particularly those with greatest need to benefit from these improvements and to become more active and for healthy day-to-day behaviours to become the norm.

Healthy place shaping

The previous chapter outlined several policies in relation to walking and cycling infrastructure. However, we also need to consider the wider role of how we design our urban environment to make it easy and enjoyable for people to walk and cycle, including the design and connectivity of our streets.

Streets play a role in all journeys and have a significant impact on people's experiences of travel and everyday lives. Creating attractive streets in Oxfordshire is essential to delivering our vision.

Healthy place shaping explainer

<u>Healthy place shaping</u> is a collaborative approach which aims to create sustainable, well designed, thriving communities where healthy behaviours are the norm and which provide a sense of belonging, identity and community.

Healthy place shaping can apply to new developments and in the regeneration of existing communities. It involves action across the following three key workstreams:

- 1. **The built environment** Shaping the built environment, green spaces and infrastructure at a local level to improve health and wellbeing.
- Community activation Working with local people, local community organisations, businesses and schools to engage them in developing places, facilities and services.
- 3. **New modes of care** Re-shaping health, wellbeing and care services, and the infrastructure which supports them, to achieve health benefits.



Figure 13 – Visualisation of the Healthy Place Shaping pillars for the Bicester Healthy New Town project²⁷.

²⁷ Active Oxfordshire

As a county, healthy place shaping is now a core strategic priority and we are embedding the approach through the work of the Future Oxfordshire Partnership and Health and Wellbeing Board. This will ensure that development is inclusive, that it addresses the current health inequalities in the county, and that it results in the creation of healthy communities.

Oxfordshire is also leading the way in terms of implementing this place-based approach having developed and tested it through the Healthy New Town programmes in Bicester and Barton.

Designing streets that prioritise people over motor vehicles will create places where people feel welcome, safe and choose to walk and cycle. However, there is a need for a new approach to street design if these aspirations are to be met.

Previously, we have tried to maintain traffic flow whilst accommodating other modes but driving remains the more attractive mode. Our new Street Design Guide, endorsed for adoption by cabinet in September 2021, proposes a new approach to tackle this and will be a key guidance document alongside District Design Guides.

To further support this new approach and to support application of our transport user hierarchy, we are also promoting use of the Healthy Streets Approach.

Healthy Streets Approach

The Healthy Streets Approach is about a gradual shift to a system more focused on people and provides a framework for making human health the central aspect of planning²⁸. Ultimately, the Healthy Streets approach is about improving human experience on all streets.



Figure 14 - Healthy Streets indicators²⁹

²⁸ <u>https://healthystreets.com/</u> ²⁹ <u>https://healthystreets.com/</u>

In order to achieve this, the Healthy Streets Approach has identified 10 indicators for assessing how streets feel for human beings. There are assessment tools available that enable us to assess streets and scheme proposals against the indicators so that we can understand how appealing they are to walk, cycle and spend time in.

By embedding the Healthy Streets Approach into relevant guidance and decision making processes we can identify improvements to existing streets and seek improvements against all indicators for future proposals.

Why is this policy needed?

The Healthy Streets Approach is required in Oxfordshire if we are to deliver our vision to make walking, cycling, public and shared transport the natural first choice. A new approach is needed that reduces the dominance of vehicles and improves streets for all users.

Improving people's experiences of streets will contribute to the delivery of our vision and key themes. Notably, the Healthy Streets Approach will help us to deliver a zerocarbon transport network, improve health and wellbeing and create healthy, dynamic communities.

What are the benefits for people in Oxfordshire?

Streets are central to everyday life in Oxfordshire. They play a role in all transport journeys and are places where people shop, work and spend time. Improving the experience of being on Oxfordshire's streets will therefore improve people's local areas and their everyday lives.

Improving streets to encourage walking and cycling will help to improve public health, reduce road noise, improve air quality and make local areas more relaxing. Furthermore, the Healthy Streets approach will help to tackle inequalities by improving streets for all users and giving greater transport choice.

Policy 11 – Oxfordshire County Council will embed the Healthy Streets Approach and <u>Design Check Tool</u> into relevant guidance and decision making processes to improve the human experience of streets and encourage walking and cycling.

Health Impact Assessment

In support of the Healthy Streets Approach, we are also proposing to expand the use of Health Impact Assessments (HIAs). HIAs are a tool used to identify the health impacts of a plan or project.

They also produce recommendations for decision makers and stakeholders which aim to maximise a proposal's positive health effects and minimise its negative health effects, while maintaining a focus on addressing health inequalities.

HIAs must look at the issue of health comprehensively, including the range of wider determinants of health and inequality, and not focus solely on access to health services. It will identify any unintended health consequences and a clear analysis of whether the health of the whole population or just certain sections will be affected.

HIAs can be used to assess Transport Plans and Policies and individual infrastructure schemes. The level of HIA required will depend upon the scale and impact of the development. An initial screening will identify an infrastructure proposal's possible impacts and identify where a full HIA may be required.

The checklist in Appendix 1 has been designed to support HIAs. It provides questions to consider when assessing a proposal. The questions are not exhaustive, and not all questions will be of relevance to all proposals.

As part of the LTCP, we will expand the use of HIAs to include all major transport schemes or plans. This will further ensure considerations about health are embedded in the planning and design process.

Why is this policy needed?

Major development can impact on health in a variety of ways including through noise and pollution during the construction phase, increased traffic movements and greater competition for limited open space.

Equally, development can deliver improvements such as improved access by walking, cycling and public transport and the provision of opportunities to access green spaces, services, cultural and community facilities.

HIAs provide a systematic framework to identify the potential impacts of a development proposal on the health and well-being of the population and highlight any health inequalities that may arise. HIAs can highlight mitigation measures that may be appropriate to enable developments to maximise the health of communities.

What are the benefits for people in Oxfordshire?

Requiring the use of HIAs will ensure that future development and improvements to the transport network across Oxfordshire positively impacts on existing health inequalities and creates healthy, more resilient and sustainable communities.

The use of HIAs will also provide a mechanism for putting the healthy place making principles into practice and delivering improvements to health and well-being.

Policy 12 – Oxfordshire County Council will require transport plans and infrastructure schemes to deliver health benefits and to mitigate any negative impacts by:

- a. Requiring all major schemes or plans where potential health issues are likely to arise, to screen for possible health and wellbeing impacts.
- b. Requiring a Rapid or Full HIA to be submitted for larger-scale infrastructure proposals.

Guidance and standards for new development

In order to achieve our aspirations for healthy place shaping we can't just focus on street redesign. Very few streets are redesigned each year and large scale public realm projects are high cost for a limited geographic area.

We need to focus on small improvements, changes and reprioritisation of space to improve the human experience on all streets. This can be achieved in a variety of ways such as through the planning process and community led projects.

A key way in which this can be achieved is by embedding these principles into guidance and standards for new development so that they are built in from the outset. This will ensure that healthy places are created and prevent the need for retrofitting.

Standards for new developments will also help to deliver our vision by ensuring that walking, cycling, public and shared transport are the natural first choice for travelling within new developments and between new and existing settlements.

Why is this policy needed?

Significant housing growth is planned for Oxfordshire between 2021-30. This policy is needed to ensure that new residential development creates sustainable, healthy communities. It will ensure there is relevant infrastructure and safe, well connected routes that reduce the need for travel, maximise use of walking and cycling and is fit for the future to avoid the need for costly retrofit measures.

The aim is to make it easy, attractive and convenient to walk, cycle or use public transport within new residential developments and between new and existing settlements.

What are the benefits for people in Oxfordshire?

Creating comprehensive networks for cycling, walking and public transport at an early stage within new residential areas, which also connect with existing active travel infrastructure, will help to make walking and cycling more convenient for most journeys than private car usage.

Designing new developments that prioritise walking and cycling will also create healthy, vibrant communities that have good air quality, low noise pollution and will achieve carbon reduction targets. Being active outdoors with the opportunity to be sociable also brings important benefits to mental wellbeing.

Policy 13 – Oxfordshire County Council will embed the standards for residential developments (Appendix 2) into relevant guidance and decision making processes and will work with District and City Councils so that they are reflected in local planning guidance and design codes.

Low Traffic Neighbourhoods

As highlighted previously, healthy place shaping is a key aspect of encouraging walking and cycling. Designing streets that prioritise people over motor vehicles will create places where people feel safe and choose to walk and cycle.

The Waltham Forest Low Traffic Neighbourhood (LTN) survey found that traffic was the key factor affecting local people's perception of the quality of their streets; with too much traffic the key complaint (50% of responses) and less traffic, less noise and safer roads the key benefits (80% of responses) of the LTN.

There are various tools available that can help to prioritise people over motorised vehicles. One of the most effective is the deployment of Low Traffic Neighbourhood's.

LTNs are residential areas where through motor traffic is prevented by traffic filters, whist still allowing access for cycling and other forms of micromobility such as escooters (where legally allowed). LTNs create walking and cycle friendly streets and a better liveable environment for residents.

Traffic filters can be bollards or planters, which prevent motor traffic driving through it, but have gaps wide enough for people walking and cycling and those with buggies, mobility scooters or wheelchairs to pass through. On bus routes only, traffic filters permit buses, taxis and private hire vehicles through but not general traffic. These are backed up by automatic number plate recognition (ANPR) cameras.

Case study – Oxford Low Traffic Neighbourhoods

During March 2021, we introduced a trial of 3 LTNs within the Cowley area of Oxford. These were implemented using some of the £2.98 million in funding received from the Department for Transport's Active Travel Fund.

Temple Cowley, Church Cowley and Florence Park were chosen for the LTNs because drivers from outside the area take shortcuts along the residential streets and there are strategic cycle routes running through the neighbourhoods.

We have introduced the LTNs via a legal process called an Experimental Traffic Regulation Order (ETRO). In an ETRO, the Council introduces the scheme as an experiment first and there is then a six-month period when the public can see for themselves the impact of the scheme and the Council can monitor its impacts before deciding whether to confirm, cancel or extend the ETRO.



Why is this policy needed?

LTNs have great potential to make neighborhoods safer, cleaner and more desirable. They enhance community interaction and promote walking and cycling options for residents.

Despite initial concerns, it has also been found that they are good for the local economy – with local shops and businesses seeing improved revenues from increased footfall.

They help to build people's cycling confidence on quiet, safer streets, promoting improved public health and reducing air pollution. All this helps to make communities where people want to live.

LTNs are also an essential element of wider plans to promote cycling and walking as they are the most effective way of creating Quietways along key residential routes, such as from suburbs to a town centre, which would otherwise be used heavily by motor traffic.

What are the benefits for people in Oxfordshire?

Benefits of LTNs include reducing traffic speeds and traffic volumes on residential roads, reducing air pollution, making it easier and safer to cycle, making it safer for children to travel and play in the street and making it easier and safer for vulnerable people to cross streets and thereby walk to local facilities.

Another element of LTNs is to create parklets – small pedestrian areas of urban space which can provide greenery, seating and trees and places for residents to meet up and children to play.

Policy 14 – Oxfordshire County Council will support the extension of low traffic neighbourhoods (LTNs), particularly where they support the creation of strategic safe walking and cycling routes.

Policy 15 – Oxfordshire County Council will encourage the use of filtered permeability in new developments to create LTN's and strategic walking and cycling routes.

20-minute neighbourhoods

Healthy place shaping also extends to ensuring there are relevant services within residents' local areas to walk or cycle to. By providing residents with relevant goods and services within a 20 minute walk they are more likely to walk or cycle.

Oxfordshire currently performs poorly in this respect. The Geographical Barriers to Services deprivation domain, considers the accessibility of people to local services. As highlighted by the deprivation map below, many of the rural areas of Oxfordshire suffer disproportionately from this type of deprivation. Overall, 21% of the total population live within areas that are ranked within the worst 10% of areas nationally.

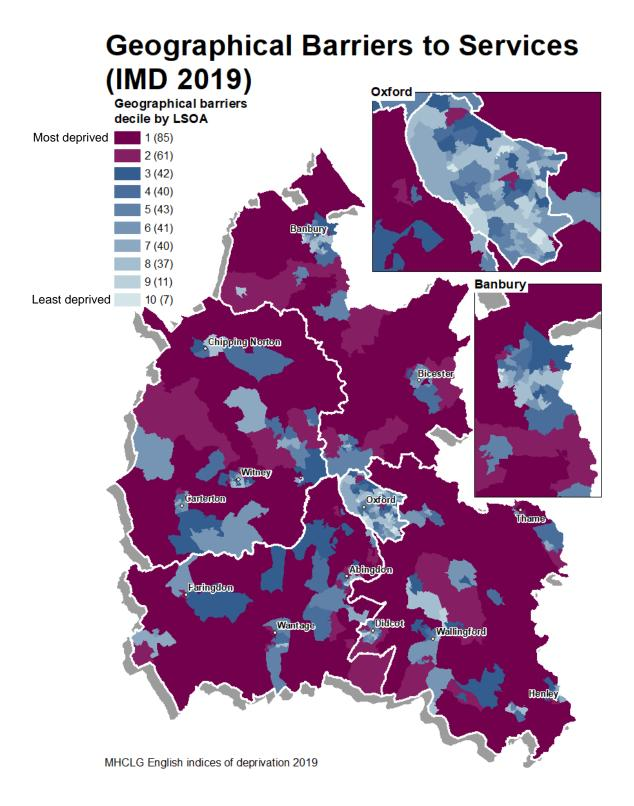


Figure 16 – Deprivation across Oxfordshire: Geographical access to services domain³⁰

³⁰ English indices of deprivation 2019 - GOV.UK (www.gov.uk)

Similarly, we have conducted an initial analysis of the number of food retailers accessible within a 10 minute walk of an area. This analysis is shown below and highlights the scale of the challenge. Outside of Oxford there are currently few towns that offer good access to food retailers by foot. There will be an opportunity to further analyse this work through the area transport strategies.

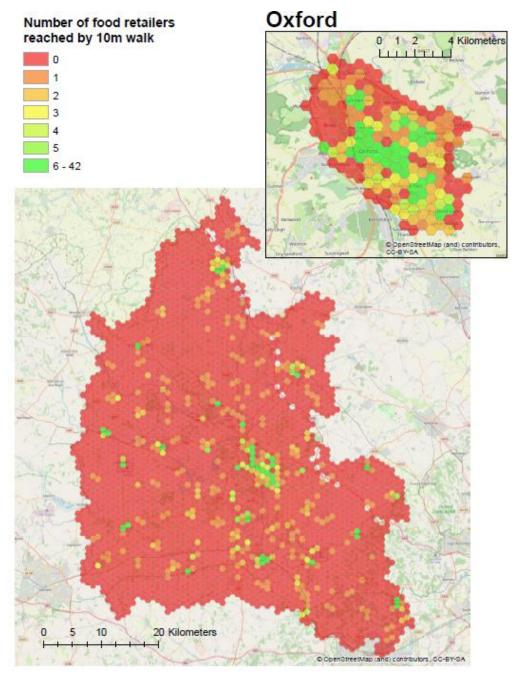


Figure 17 – Number of food retailers reached by a 10 minute walk in Oxfordshire

In order to address these issues and improve access to services within a 20 minute walk we are promoting the 20-minute neighbourhood concept.

The 20-minute neighbourhood is a model of urban development that creates neighbourhoods where daily services can be accessed within a 20 minute walk. The idea originated in Portland, Oregon, was taken up in Melbourne, Australia. It is now

supported by the Royal Town Planning Institute (RTPI) and the Town and County Planning Association (TCPA) in the UK.

The aim of such neighbourhoods is to regenerate urban centres, enhance social cohesion, improve health outcomes and support the move towards zero-carbon targets through increasing walking and cycling.

The following figure in the Plan Melbourne 2017-50³¹ outlines the hallmarks of a 20minute neighbourhood:



Figure 18 – Summary of 20-minute neighbourhood features³²

From a transport and connectivity perspective, 20-minute neighbourhoods can apply to existing and new settlements, in both rural and urban settings. They need to:

- Be safe, accessible and well connected for people walking and cycling
- Offer high-quality public realm and open spaces
- Provide services and destinations that support local living
- Facilitate access to quality public transport that connects people to jobs and higher-order services
- Deliver housing at densities that make local services and transport viable
- Facilitate thriving local economies

The 20-minute neighbourhood concept is more challenging in rural areas but can be tailored to apply. This can be through developing our market towns as 20-minute

³¹ Victoria State Government: Plan Melbourne 2017-2050

³² Victoria State Government: Plan Melbourne 2017-2050

neighbourhoods or by improving walking and cycling connectivity between small villages so that a range of services are accessible locally and can be shared³³. Measures such as the SATN and Greenways will help us to achieve this.

Why is this policy needed?

The COVID-19 pandemic has highlighted the importance of liveable neighbourhoods as places for social interaction and for accessing goods and services within an easy 20 minute walk. It has also accelerated changes in shopping and working.

The shift to online retail has further undermined the health and prosperity of the traditional High Street. Applying the 20-minute neighbourhood concept to our cities, towns and rural areas would see a better mix of uses, more activities, and a more flexible retail offer which would revitalise our town and city centres.

What are the benefits for people in Oxfordshire?

The 20-minute neighbourhood model can help to create inclusive mobility, enabling those without or unable to afford a car, and those with mobility issues, such as older people, and those with hidden disabilities, such as autism, to access services locally.

Walkable neighbourhoods promote healthy lifestyles, while ensuring community facilities are accessible to people of all ages and abilities. Reducing the need for travel by car will also support the LTCP vision and help to improve air quality.

In this way 20-minute neighbourhoods address some of the drivers of health inequality, with residents who may have felt socially excluded able to access the services that they need in a sustainable way and in a welcoming environment.

Policy 16 – Oxfordshire County Council will work with District and City Councils to seek to ensure that regeneration schemes and new developments support application of the 20-minute neighbourhood model to create walkable, vibrant neighbourhoods.

Policy 17 – Oxfordshire County Council will work with District and City Councils to apply the 20-minute neighbourhood concept in our market towns and rural areas. We will also seek to enable the sharing of facilities in smaller towns and villages by delivering policies to improve walking and cycling connectivity in rural areas.

School Streets

As highlighted in the 20-minute neighbourhood policy, healthy place shaping includes creating environments that improve accessibility for all users. In particular there is a need to consider how streets can better cater for the needs of young, older and disabled residents.

Children are particularly vulnerable and susceptible to the impacts of physical inactivity and air pollution. By encouraging walking and cycling at a young age there is also an opportunity to embed these travel choices.

³³ Town and Country Planning Association – 20 Minute Neighbourhoods

One of the main opportunities for children to walk or cycle is travelling to school. A generation ago, 70% of children walked to school, now it's less than half. This is damaging children's health and congesting our neighbourhoods³⁴. Even in a more active county like Oxfordshire, 41.6% of children don't meet physical activity recommendations³⁵.

The 'school run' significantly increases traffic congestion and exposes children to increased road safety hazards. High volumes of stopping and starting traffic can also result in localised air pollution spikes around school gates. This air pollution has long term health impacts on children and increases incidences of hospitalisation.

In order to address these issues and create a healthier environment for children travelling to school, we are promoting the creation of School Streets. A School Street is a timed road closure that restricts access for motor vehicles at school drop-off and pick-up times. During closure times, roads around the school site will only be open to people walking, cycling, and anyone in a vehicle with a valid exemption.

Case study – Oxfordshire School Streets

In May 2021, we conducted a small number of school street trials as part of our Department for Transport funded active travel programme. The trials included 4 schools in Oxford, 2 in Bicester, 1 in Witney and 1 in Abingdon.

The pilot schemes each ran for six weeks, Monday to Friday, during term-time only. During this time lots of data was collected about the closures, from surveys and air quality data where available.



Figure 19 - Pictures taken during the School Street trials across Oxfordshire³⁶

Data is still coming in from the project, but at the time of writing, 59% of residents and parents said they supported the School Streets and 60% of pupils said they felt the road outside their school felt safer or much safer during the School Street trial. For further information about the trials or for schools interested in taking part in future school streets please visit the School Streets page on the County Council <u>website</u>.

³⁴ https://www.livingstreets.org.uk/walk-to-school

³⁵ Sport England, Active Lives Children and Young people Survey 2019/20

³⁶ Sustrans

Why is this policy needed?

A major barrier to parents allowing children to walk or cycle to and from school is the level of traffic and inconsiderate parking outside the school gate. Creating a car-free environment outside school gates will help to:

- Encourage walking and cycling to and from school
- Improve air quality outside the school gate
- Develop children's ability to travel independently
- Improve the perception of road safety outside the school

A school street will not be suitable for every school. Where it is not a suitable option the County council will work with the school to identity other opportunities for increasing walking and cycling.

What are the benefits for people in Oxfordshire?

School Streets aim to create a safe, welcoming and attractive environment where children, parents and teachers can walk, cycle, scoot or park and walk to school with less risk of air pollution and traffic congestion.

Evaluation of earlier school street schemes have shown that motorised traffic not only decreases on the school street where the scheme has been implemented, but also on surrounding streets. This suggests a change in behaviour with people swapping cars for walking and cycling.

Policy 18 – Oxfordshire County Council will ensure that new school locations are designed to school streets standards.

Policy 19 – Oxfordshire County Council will work with existing schools, that express an interest, to develop a programme of walking and cycling measures for travel to and from school, including where appropriate school streets. Priority will be given to more deprived communities in Oxfordshire.

Road safety

Improving road safety remains a fundamental part of our LTCP. There has been a long term downward trend in reported collisions and injuries in the county. It is important that we continue this trend and minimise road danger for all users.

This chapter builds on our heathy place shaping proposals and seeks to minimise road danger. This will be key to achieving our vision and creating places where walking and cycling is the natural first choice.

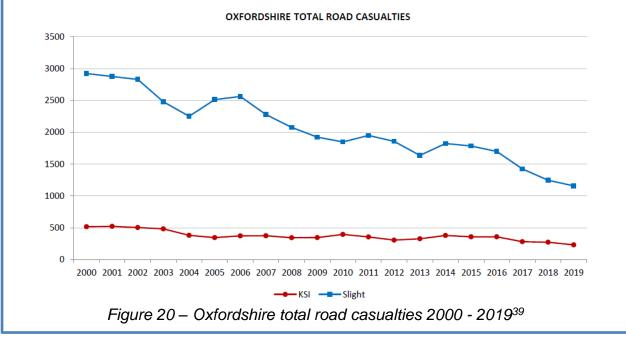
Road safety

We know that concerns over safety can diminish the quality of life of residents and deter walking and cycling. This has been highlighted in the National Travel Survey where road safety was cited by 24% of respondents as to why they do not cycle more and too much traffic was also cited by 16% of respondents³⁷.

Road safety explainer

In 2019 there were 1389 total road traffic casualties in Oxfordshire, a 9% decrease from 2018 and a 52% decrease since 2005³⁸. Of these casualties, there were 231 killed or seriously injured (KSI) in 2019. There has been a gradual decrease in the number of KSI since 2014, however cycle casualty numbers have seen an upward trend over the last year.

When compared to its statistical neighbours Oxfordshire's performance is ranked somewhere in the middle with regards to total casualties per 1,000 of the population. This figure is similar to that of the overall national picture. Oxfordshire has reduced the number of KSI casualties per 1,000 of the population and is now performing better than many of its statistical neighbours.



 ³⁷Department for Transport: Walking and Cycling Statistics, England: 2019
 ³⁸ Oxfordshire County Council Road Traffic Accident Casualty Data Summary 2019

³⁹ Oxfordshire County Council Road Traffic Accident Casualty Data Summary 2019

Applying valuations issued by the Department for Transport (DfT), the value of preventing road traffic collisions on Oxfordshire's road is over £150 million each year. Even this high figure fails to capture the devastating personal consequences of fatal and severe injuries.

There are many other costly consequences of poor road safety. Some of these, such as the often lengthy traffic delays following a collision, directly impact on road users.

Addressing car dominance by prioritising people walking and cycling will be a significant first step in tackling road danger. We will support this by continuing to work on a range of road safety projects.

Why is this policy needed?

Oxfordshire County Council as the Traffic Authority for all roads in the county has a statutory duty to maintain the highway in a safe condition, and also to address road safety problems by carrying out road safety engineering schemes and programmes of road safety education and training, subject to the resources available.

We recognise that many other partners also have major roles in delivering improved safety, including national government, the police, vehicle manufacturers, local communities including parish councils and developers of new residential and commercial premises.

Reflecting these shared roles and responsibilities, the County Council has long been engaged with local partners and recognising the role new technologies will play in further reducing risks, is actively involved in collaborative projects with new partners.

It is also anticipated that powers to enforce moving traffic offences (in addition to the powers to enforce parking controls) will be extended to traffic authorities outside London in the relatively near future.

What are the benefits for people in Oxfordshire?

Reducing risks on our highway network will deliver personal and economic benefits to people and businesses in Oxfordshire and will be key to achieving more walking and cycling, thereby contributing to delivery of our vision.

Policy 20 – Oxfordshire County Council will continue to discharge its statutory duties in respect of road safety and will work with partners and stakeholders to develop and implement measures that reduce the risk of collisions with a particular focus on providing safe and attractive infrastructure for vulnerable road users, including people walking and cycling, of all ages and abilities.

20mph zones

Oxfordshire County Council, as the Highway Authority, is responsible for the setting of all local speed limits across the road network throughout Oxfordshire excluding motorways and trunk roads.

We want to make our built environments safer places to walk and cycle. To enable this to happen 20mph speed limits are being used to help promote alternative modes of transport for local travel. This programme links into the Healthy Streets Approach. The 20mph Speed limit falls under the Local Speed Limits; 20mph, 40mph and 50mph, which are set by Local Authorities and guided by <u>DfT Circular 1/13 Setting</u> <u>Local Speed Limits</u>

Reduced vehicle speeds help to tackle the dominance of motor vehicles and makes them less imposing to residents walking and cycling. Reduced vehicle speeds also help to reduce the number of casualties and road danger. 20mph speed limits provide drivers more reaction time and reduce the stopping distance required. A person is five times less likely to be fatally injured if hit at 20mph than at 30pmh⁴⁰.

We are aware that 20mph zones alone will not reduce vehicle speeds. Lower speed limits need to be accompanied by measures to improve compliance such as enforcement, design and education. We will continue to work on the delivery of supporting measures, including the investigation of average speed cameras.

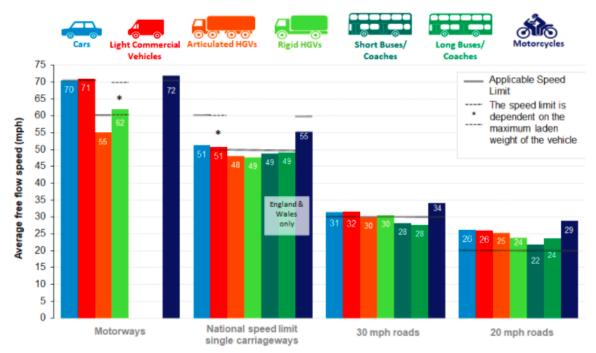


Figure 21 – Average free-flow speeds by vehicle and road type in Great Britain⁴¹

Case study - 20mph trial programme

In 2021 we undertook five 20mph trial sites within Oxfordshire to establish the best methodology for the implementation of a proposed countywide approach. All of the sites amended existing 30mph limits to 20mph limits via a phased approach of initial sign only changes that were supported by further engineered designs to reduce vehicular speeds if required.

⁴⁰ Transport for London: Mayors Transport Strategy 2018

⁴¹https://www.gov.uk/government/statistics/vehicle-speed-compliance-statistics-for-great-britain-2020/vehicle-speed-compliance-statistics-for-great-britain-

It should be noted that signage and road markings for 20mph speed restrictions are not included within this policy and are covered by Road Markings & Road Studs Procedure and the Traffic Signs Procedure. Furthermore, we do not enforce speed limits, the responsibility of this function lies with Thames Valley Police.

A 20mph speed restriction should be considered wholistically as part of a programme to reduce vehicle speeds and improve road safety. The imposition of any new speed restriction, or amendment to existing speed restriction, requires a Traffic Regulation Order to be made.

Why is this policy needed?

The 20mph Approach is required in Oxfordshire if we are to deliver our vision to make active travel, public and shared transport the natural first choice. To achieve this a new approach is needed that reduces the speed of vehicles in areas that meet a set-criteria to reduce the dominance of vehicles, improve the experience of being on streets and making walking and cycling safer.

What are the benefits for people in Oxfordshire?

The 20mph programme will improve streets to encourage walking and cycling. This will contribute to the delivery of our vision and key themes, notably the delivery of a zero-carbon transport network, improved health and wellbeing and the creation of healthy, dynamic communities.

As described elsewhere, encouraging a wide range of people to choose to walk and cycle will help to improve public health, improve air quality and make local areas more relaxing. The 20mph approach will provide wider benefits to wellbeing such as reduced casualty rates and reduced road noise and vibration.

An effective speed limit policy can also contribute significantly to ensuring the efficient working and enforcement of road traffic regulations and the maintenance of effective traffic control.

Policy 21 – Oxfordshire County Council will promote 20mph as the default limit for roads through residential, villages and retail areas to ensure speeds are appropriate for the nature, environment and location.

Policy 22 – Oxfordshire County Council will permit sign only 20mph schemes to be implemented regardless of the existing speeds travelled.

Policy 23 – Where a new 20mph speed restriction is proposed, the County Council will carry out a consultation with public bodies such as the police, district and parish councils and local residents as per our statutory duties.

Policy 24 – Oxfordshire County Council will continue to work on the delivery of supporting measures to improve speed limit compliance. This includes the investigation of average speed cameras.

Equestrians

As well as traditional road users, Oxfordshire has a high number of horse riders and horse owners who use the roads and PRoW network. These equestrian interests contribute to the local economy through spending on livery and associated goods and services.

In 2011 the government endorsed the Strategy for the Horse Industry in England and Wales. Aim 5 of that strategy is increasing access to off-road riding and carriage driving. The aim's strategic objectives are:

- Ensuring a joined up and well-maintained network of equestrian ProW.
- Increasing provision of other off-road equestrian routes and of areas with equestrian open access.
- Continuing safety education for motorists, riders and carriage drivers.
- Ensuring urban and suburban riding and carriage driving are promoted and improved as well as rural riding and carriage driving.

In the years since then, Oxfordshire Rights of Way Improvement Plans and Local Transport Plans have included some consideration of equestrian issues. The government's strategic objectives are still relevant and still require additional action.

Why is this policy needed?

Equestrian interests need to be considered and integrated as part of development planning, transport planning, road safety and road maintenance strategies and work on the ground. This will help to improve safety, minimise risk and improve inclusivity.

Engagement with local equestrian users will also help to identify where limited resources could be best targeted and where opportunities could be gained.

Key points for considering equestrians

The following points will help ensure more safe access to off-road riding and carriage driving and use of roads and public rights of way:

- Development affecting public rights of way that are available for horse riding need to provide safe and convenient routes at all stages.
- Horse or multi-user crossings on carriageways should be planned in from the start or retrofitted, ensuring that they are maintained to be fit for purpose.
- On a case-by-case basis, highway authority powers can be used to provide horse riders with access to cycle paths and grass verges.
- Maintenance for unclassified and unsurfaced roads could be adapted to make use by horses safer.
- Inclusion of equestrians in urban fringe and rural area network assessments can facilitate better connectivity and reduce the need to mix with road traffic.
- Public rights of way maintenance need to be inclusive of horse interests to ensure a safe, pleasant and easy to use network for more people.

Policy 25 – Oxfordshire County Council will consider the needs of equestrian users in roads and highways strategies and planning as well as operations. Oxfordshire County Council will continue to embed Aim 5 of the Strategy for the Horse Industry in England and Wales into relevant guidance and decision-making processes in order to improve safety, network connectivity and network quality for equestrians

Public transport

Encouraging an increased number of public transport trips will also be an essential part of delivering our vision. Increased public transport use will help to reduce the number of private vehicle trips and deliver air quality improvements.

We view the different modes of walking, cycling and public transport, as part of one connected system rather than as competing modes. By viewing these modes as a connected system there is an opportunity to enable multi-modal journeys and improve connectivity across the county. Ultimately, public transport needs to be combined with walking and cycling to provide a viable alternative to the private car.

Walking, cycling and public transport are more space efficient than private cars. For example, buses can carry up to 120 people. There is the potential for more trips to be taken by bus and train in Oxfordshire which would reduce the number of vehicles on the county's roads. Reduced vehicle traffic will help us to reallocate street space for walking and cycling and make Oxfordshire's streets more welcoming places.

For both rail and bus, we will seek to understand and address the impacts of the COVID-19 pandemic as more data becomes available. However, we believe that public transport will remain an important aspect of Oxfordshire's transport system.



Figure 22 – Street space required to accommodate 60 people by bus, bicycle and car⁴²

Whilst we view public transport as one connected system, we have presented our policies by individual mode for simplicity. It is through a combination of these measures that we will increase public transport use in the county.

Bus strategy

Buses are the main mode of public transport in England, and Oxfordshire is no exception. The county has historically been amongst the best performing areas in relation to bus use. In 2019 a total of 40.8 million bus journeys were made with 59.0

⁴² www.cyclingpromotion.com.au

journeys per head of population, making Oxfordshire the best performing shire county in terms of bus use per capita.

This high level of bus use has resulted in a relatively stable and comprehensive urban and inter-urban bus network. Prior to the COVID-19 pandemic, an attractive bus travel offer has been maintained on a largely commercial basis with some targeted enhancements arising from development schemes.

The Council has worked closely with its bus operator partners in recent years. Such partnership working will be increasingly important in the future as local authorities and providers work collaboratively to meet the ambitions of the Government's National Bus Strategy.



Figure 23 – Bus in Oxford city centre

However, despite an overall increase in bus usage in Oxfordshire since 2009, there has been a declining trend in recent years. The total number of passengers decreased by 6% between 2013/14⁴³ and the beginning of 2020, in line with the national trend. Similarly, the number of journeys per head of the population declined by 9% during the same period.

We also recognise that the cost of public transport fares is an issue and barrier to use for some residents. Affordable fares are essential to encourage increased use of public transport and create a fully inclusive public transport system.

In order to set an overarching approach and address these trends, a high level policy is required to establish our priorities. This will be built on by a supporting Bus Strategy in 2022. Further detail about our work in the short term can be found in our Bus Service Improvement Plan.

⁴³ Department for Transport: Annual Bus Statistics: England 2019/20

Why is this policy needed?

Effective and efficient bus networks are vital for the financial, environmental and social health of Oxfordshire's communities. They are crucial to delivering the outcomes associated with the five key themes of the LTCP.

The National Bus Strategy has placed new requirements on local authorities to enter into formal partnership arrangements with bus operators and to set out an ambitious plan for the improvement of bus services and infrastructure in the short to medium term. These proposals have been taken forward alongside development of the LTCP in order to ensure a coherent approach.

This policy will set a high-level statement of intent which is underpinned by the new partnership. This will develop over time as measures are achieved and more ambitious targets set.

What are the benefits for people in Oxfordshire?

A significant proportion of residents do not have access to a car, particularly in Oxford and Banbury. It is therefore essential to ensure that attractive and relevant bus services can be provided to avoid locking people out of employment, education, leisure, cultural or social opportunities. Other benefits include:

- There are quantified health benefits to using the bus.
- Buses represent good value for money compared to car running costs.
- Buses help tackle loneliness and social isolation, keeping people in touch with their friends and families.
- Access to employment and education opportunities are significantly improved, especially for younger people.
- Lower car use helps to tackle congestion and results in better air quality.

Policy 26 – Oxfordshire County Council will:

- a. Work in partnership with bus operators, District and City councils to maintain a commercially sustainable and comprehensive network of services which meets the needs of local residents.
- b. Explore opportunities to accelerate the transition to a zero-emission bus fleet.
- c. Seek to make the bus a natural first choice through development of infrastructure measures which give priority over the private car.
- d. Set challenging targets for improving bus use, customer satisfaction and bus journey times and review them regularly.
- e. Ensure that all new strategic development is designed for bus access and provides suitable funding for high quality services and infrastructure.
- f. Work with operators to improve the provision of bus information and multioperator ticket schemes.
- g. Work with operators to explore measures to improve affordability.
- h. Support community transport to address unmet local transport needs (further information in community transport policy).

Community transport

As part of the LTCP, it is also important to consider how we address unmet local transport needs. In order to support residents and create a fully integrated transport system, there still needs to be local connectivity where there are gaps in public transport services.

In Oxfordshire, community transport helps to provide local connectivity solutions. Community transport is part of the voluntary sector and plays a key role in filling gaps in service where public transport is not available. It can provide a lifeline in both rural and urban areas offering safe, accessible, cost-effective, flexible transport run by the community for the community.

There are many types of community transport including car clubs, community minibuses and dial-a-ride. Innovations such as Connected and Autonomous Vehicles have the potential to transform these services in the future.

Community transport can help those unable to use conventional bus services providing door to door services such as dial-a-ride. Some local community transport operations have minibuses available for community groups to use, while others provide registered local bus services that are open for all to use.

Why is this policy needed?

For some rural areas it is not sustainable to provide a bus service both in terms of demand and financial cost. Alternatives therefore need to be considered. Local communities can work together to set up their own operation, or work with an existing operator. Community Transport can offer transport to those that cannot access normal buses or trains particularly the elderly and less mobile.

What are the benefits for people in Oxfordshire?

Community transport can help remove isolation in communities by enabling residents to access services and keeping their independence. It will also contribute to delivery of our broader goals such as improved connectivity and creation of an integrated transport system.

Policy 27 – Oxfordshire County Council will:

- a. Work with local communities in the development of any new community transport schemes (including expanding existing schemes).
- b. Work with transport operators (public buses, community transport and rail) to encourage co-ordinated transport solutions.
- c. Work with community transport operators (bus and car schemes) to ensure vehicles used contribute to the Council's aims for carbon reduction.

Park and ride

Park and Ride (P&R) is another integral part of Oxfordshire's public transport network. P&R has been a part of Oxford's transport strategy for almost 50 years and is the longest-standing and one of the most successful schemes in the UK.

There are currently 5 sites with over 5,000 spaces around Oxford as well as a site at Bicester and a new site currently being progressed at Eynsham. Of the Oxford P&R sites, Oxford City Council are responsible for operating Redbridge, Seacourt and

Pear Tree with the County Council responsible for operating Oxford Parkway and Thornhill.

LTP4 proposed 5 new remote P&R sites to intercept traffic further out of Oxford, improve connectivity and enable a switch to bus earlier in the journey. This was considered necessary due to delays which occur on all approaches to the ring road.

5 new sites were proposed at Eynsham (A40), Cumnor (A420), London Oxford Airport (A44), Sandford (A4074) and Lodge Hill (A34 near Abingdon). Some expansion of the existing sites at Oxford Parkway and Thornhill was also proposed in order to accommodate future growth. Since then, a significant expansion has been constructed and opened at the existing Seacourt site.

The new proposed P&R sites were closely linked to the concept of developing a rapid transit network for Oxford. Three rapid transit lines were identified, linking a network of new P&R sites with the major employment and housing growth areas of Oxford city centre, North Oxford and Oxford's Eastern Arc.

Case study – Eynsham Park and Ride

Work is currently progressing to deliver the Eynsham P&R identified in LTP4. The 850 space P&R is located on the A40 eastbound and will cost approximately £51.2 million. It is anticipated that construction will be complete in late summer 2024.

The P&R will help improve congestion on the A40 and provide regular and reliable public transport services into Oxford. A new roundabout will make the P&R easy to access from either direction on the A40.

The P&R site is planned to operate as a multi-modal hub linking other travel modes with buses. Users will benefit from 24-hour security, dedicated cycle storage, public toilets and parking/charging bays for electric vehicles. New and upgraded bus and cycle lanes on the A40 will also make the journey into the city quicker.



Figure 24 – Eynsham park and ride plan

LTCP approach to Park and Ride

We will continue to support the provision of P&R and recognise its importance as part of an integrated countywide transport network. However, due to the changing policy context and changes to broader areas such as the impacts of COVID-19 on travel, there is a need to reconsider our approach to P&R.

In the short term, LTP4 proposals will guide ongoing work on a case by case basis. This includes progressing work on potential outer P&R sites and continuing to develop our bus rapid transit proposals, subject to development of business cases and consideration of any impacts on existing P&R sites or bus services more widely.

Beyond this, further work is required to establish an updated strategy, and a Stakeholder working group has been set up to oversee this. This is because:

- We need to review our overall strategic approach to P&R and how it contributes to Climate Action and decarbonisation.
- P&R needs to be considered as part of a wider approach to integrating transport modes and ensuring easy and sustainable access to the bus network, including development of Mobility Hubs.
- COVID-19 has significantly impacted on the use of P&R and there is a need to gather further data about this. This approach will ensure decisions are future-proofed and best respond to the needs of users.
- There is a need to fundamentally review the P&R operating model, including charging, ticketing and its positioning as part of the overall transport network.

As part of this review, we will also consider new approaches to P&R such as smaller, 'pocket', P&R sites / mobility hubs, and potential ways to enhance existing sites such as freight consolidation or electric vehicle charging facilities.

This more detailed review will inform the development of 'Part 2' of the LTCP such as informing the development of the area and corridor transport strategies.

Policy 28 – Oxfordshire County Council will continue to support the development of Park and Ride and bus rapid transit in the county, on a case by case basis and subject to careful consideration.

Policy 29 – Oxfordshire County Council will work with partners and Stakeholders on a more detailed review of Park and Ride in order to establish an updated strategy that accounts for the impacts of COVID-19 and considers potential new approaches.

Rail strategy

Oxfordshire occupies a pivotal point in the UK rail network, with rail lines heading north, south, east and west passing through the county. The railway is a national network but a vital local asset helping to transport both people and goods.

The rail network is also a vital component in supporting Oxfordshire's economic development by linking key locations in the Oxfordshire Knowledge Spine both with each other, with key regional destinations in the OxCam Arc and EEH areas and with the rest of the United Kingdom.

Rail also has a critical role in supporting planned housing and employment growth and there are significant opportunities to develop and enhance the rail network in Oxfordshire.

Improvements to the county's rail network will also help to increase capacity for rail freight. An increased amount of rail freight will tackle many of the issues associated with freight movement. Further detail about this can be found in the accompanying Freight and Logistics Strategy.

Rail usage explainer

Rail usage has been consistently increasing in the county since 1997. There were 21.7 million entries and exits to Oxfordshire rail stations in 2019-2020⁴⁴. This is a 197% increase since 1997 and a 26% increase since 2015-16.

In order to identify these opportunities to enhance rail usage in Oxfordshire, the Oxfordshire Rail Corridor Study (ORCS) was conducted in 2020-21. The study was funded and progressed as a partnership between the Department for Transport, local stakeholders and the rail industry.

The study identified the need for a 70% increase in services as well as improved calling patterns and service coverage by 2028. Key proposals from the study are:

- The majority of passenger services are extended through, rather than terminating at, Oxford station.
- Provision of new direct services to Bristol and Swindon.
- Strengthening of connections with Birmingham, Worcester, and the South Coast to support Oxfordshire's economic growth.

The Oxford Phase 2 works have been identified as the critical next step to delivering the 2024 ambitions. A portfolio of interventions is required to deliver the 2028 ambitions, some of which can be associated with individual service enhancements, but the majority represent a comprehensive system upgrade between Oxford North Junction and Didcot.

Further examination of capacity improvements in the Oxford area is currently being progressed as part of the Oxfordshire Connect project. We plan to use these projects to guide our approach to rail in Oxfordshire. We will also build on these studies and use them as the basis for updating our overall rail strategy.

We will publish a separate rail strategy in 2022, as 'part 2' of the LTCP. This will build on the ORCS and Oxfordshire Connect projects and identify potential future rail projects, feasibility studies and opportunities across Oxfordshire. It will also take into account:

- Decisions on rail priorities and funding set out in this autumn's Government spending review.
- National rail policy direction on decarbonisation, operating models and funding (in the context of a still-uncertain world for post COVID-19 rail travel).

⁴⁴ Office of rail and road: Time series of passenger entries and exits by station

• Local priorities and opportunities as part of our area and corridor transport strategies also being developed in LTCP 'part 2'.

Why is this policy needed?

Developing a detailed rail strategy is important to establish clear priorities and guide future development of the network. Rail is a genuine alternative to roads for strategic longer distance and local trips. With further targeted work, Oxfordshire can become a welcoming crossroads for rail services across the country.

What are the benefits for people in Oxfordshire?

Implementation of the rail strategy will help to improve capacity and connectivity between our major employment hubs, providing a step change in rail travel options. These improvements will encourage rail use by making services more attractive and increasing access to them.

Increased rail use will reduce the number of private vehicle journeys, contributing to delivery of our vision and delivering the associated benefits. Improving rail connectivity will also increase access to jobs, education and training. It can therefore help to tackle inequality in the county and improve opportunities for local people.

Policy 30 – Oxfordshire County Council will use the Oxfordshire Rail Corridor Study and Oxfordshire Connect projects to guide our approach to rail and priorities for rail investment in Oxfordshire. We will publish a separate rail strategy in 2022 that builds on these projects and identifies potential future rail projects and opportunities across and through Oxfordshire.

Air travel and connectivity

As part of the LTCP we also support improved public transport access to air travel services which are key regional destinations. Oxfordshire is an attractive location because of its journey time from international gateways. Improving connectivity to these gateways is therefore essential in maintaining Oxfordshire's international competitiveness and supporting the county as a popular tourist destination.

Oxfordshire is also home to air travel assets, which are a part of the wider transport infrastructure. RAF Brize Norton is the primary airport for the UK military and London Oxford Airport is located to the north of Kidlington. Whilst we cannot directly influence air travel, we will continue to support these assets, seek to improve access to them and monitor future opportunities.

Why is this policy needed?

The existing transport links to Heathrow airport play a vital role in maintaining and enhancing international connectivity for passengers and freight. However, road links to Heathrow airport are used by a high volume of through traffic which can result in long delays to journeys. Improving public transport links to Heathrow, notably by rail, will therefore have a key role to play in maintaining the county's international connectivity, whilst supporting a shift to more sustainable transport.

Reliable and easy links to Gatwick Airport, Birmingham Airport, Stansted Airport and Luton Airport are also important. We will continue to seek improved public transport connectivity to these airports.

Working with partners we will support the growth of London Oxford Airport. It will be important that we seek to improve sustainable transport access as part of this to minimise impacts on the road network.

There may also be opportunities in the future for London Oxford Airport, or other smaller aerodromes, to support unmanned aerial vehicles (UAV) or electric vertical take-off and landing (eVTOL) taxis which we will monitor and explore as appropriate.

What are the benefits for people in Oxfordshire?

Improving access to airports by more sustainable transport means will help to move people and goods more efficiently. This will support Oxfordshire's economy and ensure the county remains an attractive destination.

Improved public transport access to airports will also increase the range of transport options available to residents and tourists. This will help to tackle road congestion issues and improve air quality.

Policy 31 – Oxfordshire County Council will support the development of public transport improvements to air travel services in order to support the county's economy and residents, whilst minimising the environmental impact of journeys.

Policy 32 – Oxfordshire County Council will seek to support the county's air travel assets and improve sustainable transport access to these. We will also monitor and explore opportunities for these sites to support unmanned aerial vehicles (UAVs) and electric vertical take-off and landing taxis (eVTOLs) as appropriate.

Multi-modal travel

Having outlined our plans for the individual public transport modes, it is important to bring the thinking back to how these modes are integrated. Ultimately, if we are to increase the use of public transport, journeys need to be easy and attractive. Enabling viable multi-modal journeys is a key part of this.

Multi-modal travel (or multi-modality) refers to the combination of different modes of transportation in the course of a journey. This can include private motorised vehicles, public transport, walking and cycling.

Multi-modal travel underpins our thinking about the various modes of public transport forming one connected system and recognises that these modes are not mutually exclusive and, in many cases, support one another.

For example, public transport usage also supports walking and cycling. Walking is often a critical stage in enabling a longer journey, such as walking to the bus stop or train station⁴⁵. Cycling to train stations has already experienced a major growth and needs further development and encouragement. Residents using public transport are therefore more likely to walk or cycle which will help to improve their health.

⁴⁵ Government Office for Science, Walking in the UK transport system: how and why is it changing?, 2018

Multi-modal journeys require thinking about infrastructure and service times in a coordinated way. Adequate cycle and motorcycle parking at train stations, synchronised departure times between trains and buses or combined ticketing are all examples of factors that affect the convenience of multi-modal options.

Because most trips already include a combination of different modes of travel, and because of the possibilities of achieving sustainable travel behaviour in an integrated transport network, multi-modality will be a key approach in delivering the LTCP.

Multi-modal journeys may be made easier in the future by the development of Mobility as a Service (MaaS). MaaS is the integration of various forms of transport services into a single mobility service accessible on demand⁴⁶. Therefore, people may be able to plan, book and pay for all stages of their journey via one app. MaaS is an emerging service that we will continue to monitor and explore with partners.

Why is this policy needed?

In the absence of good multi-modal provision, car journeys tend the be the easiest and quickest option. This policy aims to break down any physical barriers to providing a seamless travel experience.

It is essential to improve the integration between different sustainable transport modes to increase available options, reduce journey times and provide residents attractive alternatives to the private car.

What are the benefits to people in Oxfordshire?

Improved transport integration has a direct benefit for all people and businesses in terms of increasing travel options, improving journey times and making it easier to travel by sustainable modes. It will particularly those unable to access or use a car, helping to tackle inequalities and accessibility issues.

By encouraging more usage of public transport, walking and cycling, multi-modality will also benefit the whole of the county in terms of climate change mitigation, air pollution, physical and mental health, improved traffic management for all road users, the local economy and the built environment.

Policy 33 – Oxfordshire County Council will consider multi-modal travel as a central option for transport planning and will aim to achieve a greater integration of its transport system. We will seek to improve physical access and interchange facilities as well continuing to monitor and explore opportunities for MaaS with partners.

Policy 34 – Oxfordshire County Council will undertake assessments of the facilities for people walking and cycling at stops and stations on our core public transport corridors, so that we can identify opportunities for improvements in more detail.

Policy 35 – Oxfordshire County Council will work with stakeholders, including the rail and bus industry, to improve access to railway stations on foot, by cycle and bus.

⁴⁶ <u>https://maas-alliance.eu/homepage/what-is-maas/</u>

Mobility hubs

Interchange is a key aspect of the multi-modal travel experience. Seamless, easy and attractive interchange between sustainable modes is key to encouraging their use. Building on our multi-modal travel policy, we believe there are opportunities to consider new approaches to multi-modal interchanges. We are focusing on the mobility hub concept as a way to create and improve existing transport interchanges.

The term mobility hub refers to a recognisable place where there is a range of different shared and public transport modes. Mobility hubs also include additional facilities and information features to both attract and benefit the traveller⁴⁷. For example, mobility hubs may combine shared bikes, shared cars, package delivery lockers and a bus stop in one location.

Mobility hubs can be developed in a range of contexts. There is not one solution for all areas, instead mobility hubs are developed for a specific location. In Oxfordshire, this could range from rural hubs to better connect communities to public transport through to strategic interchanges at existing park and ride sites, railway stations or highway service stations.



Figure 25 – Example of mobility hubs in a suburb of Bremen⁴⁸ (left) and central Vienna⁴⁹ (right)

Why is this policy needed?

Mobility hubs will help to encourage walking, cycling, public and shared transport by linking up the existing active travel and public transport routes, creating a comprehensive transport network.

They also support several other policy areas and help to integrate them into an effective countywide transport network. For example, mobility hubs can support 20minute neighbourhoods by locating other services at or near hubs.

⁴⁷ CoMoUK mobility hubs guidance

https://commons.wikimedia.org/wiki/File:Mobil.punkt_in_Bremen.jpg
 https://www.bildstrecke.at/picture.php?/22964

Locating more services in one location will reduce journeys in terms of both frequency and length. Designing integration of mobility hubs into new development will also help ensure uptake of more sustainable travel choices by new occupants.

What are the benefits for people in Oxfordshire?

Mobility hubs will help to improve everyday lives by providing more travel choices and making it easier to switch between modes. Due to the adaptability of mobility hubs, they can be applied across the county to improve rural residents' transport options. This will help to tackle rural isolation and accessibility issues.

Mobility hubs will create well designed interchanges that are people-friendly environments. This will help to improve accessibility and ensure all users feel safe and welcome when travelling.

Furthermore, mobility hubs will help to reduce reliance on the private car by providing more options to use active or shared transport. This will deliver benefits such as reduced congestion and improved air quality.

Policy 36 – Oxfordshire County Council will support the development of mobility hubs in a range of locations and sizes in order to improve interchange opportunities, connectivity and accessibility. When developing plans for any new mobility hubs, the following matters will need to be carefully considered:

- a. The character and needs of the local area.
- b. The proximity of proposals to strategic rail, bus and active travel networks.
- c. The potential to achieve more walking and cycling.
- d. The ability to develop and improve existing assets or facilities such as stations, bus stopping areas or Park and Rides.
- e. The potential to tie in with high quality digital and renewable energy networks.
- f. The opportunity to provide complementary facilities and services such as flexible workspaces, shops and refreshment options.

Policy 37 – Oxfordshire County Council will encourage developers to design mobility hubs into development where appropriate.

Digital connectivity

Alongside more walking, cycling, public and shared transport use, reducing the need to travel will play an important role in tackling private vehicle use and the associated negative impacts.

Reducing the need to travel will be delivered in two primary ways. The first is through planning the location of services within walking distance of residents. The LTCP includes policies which address reducing the need to travel in this way such as the policy to support creation of 20-minute neighbourhoods.

The other way the need to travel can be reduced is by improving digital connectivity. Digital connectivity is the collective term for full fibre broadband connectivity, 4G and 5G mobile data connectivity. It also covers potential next generation technology such as 6G mobile data connectivity.

Digital connectivity can help to reduce the need to travel by providing residents with the ability to work, shop and access services such as GP appointments from home. In doing so we can reduce the number of trips made by car, improving air quality and creating more welcoming places for people to walk and cycle.

When travel is required, digital connectivity is important for supporting Connected and Autonomous Vehicles (CAV) which need 5G connectivity to safely navigate our highways. It also improves the journey experience for travellers using mobile phones for navigation, real time journey information or booking tickets.

Digital connectivity explainer

Oxfordshire currently has good levels of superfast broadband connectivity. Between 2014 and 2021 the Better Broadband for Oxfordshire programme has increased superfast broadband availability from 69% to 98% of premises across the county⁵⁰.

In January 2020, approximately 10% of premises in the county had full fibre connectivity which is double the national average⁵¹. However, this is significantly lower than many of the region's global competitors.

The digital infrastructure program aims to achieve 99% superfast coverage and 16% full-fibre coverage by the end of 2021.

Internet of Things

Increasing digital connectivity is creating a connected world where device-to-device connectivity is to become a standard. This is helping to create the Internet of Things (IoT). The IoT refers to a system of interrelated, internet-connected objects that are able to collect and transfer data over a wireless network without human intervention⁵².

⁵⁰ <u>https://digitalinfrastructureoxfordshire.co.uk/progress-so-far</u>

⁵¹ Oxfordshire Digital Infrastructure Strategy and Delivery Plan

⁵² https://www.aeris.com/in/what-is-iot/

Digital infrastructure

Delivering good digital infrastructure is important to support our aspirations for reducing unnecessary private vehicle use. Improving digital connectivity is a key part of reducing the need to travel in Oxfordshire.

Why is this policy needed?

Full fibre will see older cables replaced with fibre optic cabling. This is considered the highest standard for internet connections as it is fast, reliable and futureproofed. This infrastructure will be able to cope with growing demands and will not need to be replaced or upgraded for at least 20 to 30 years.

There are many drivers increasing demand for ever-faster connectivity, orientated around three key areas: the move to cloud storage and applications, the growing requirement of employees to be able to work from home and the huge growth in video-on-demand content.

In tandem, the convergence of the Internet of Things and Artificial Intelligence, both enabled by fibre connectivity, is transforming service delivery and business models, creating what is increasingly understood as the 4th Industrial Revolution.

Full fibre connections are now considered as basic a requirement for new homes along with other utilities such as water and electricity. High quality internet connections are fundamental to reducing the need to travel, particularly for businesses and increasingly for home-based employees.

What are the benefits for people in Oxfordshire?

Full fibre infrastructure built into the fabric of homes, offices, highways, signage, street furniture, public buildings and medical facilities can connect, integrate and enable many applications.

This will provide an important contribution to achieving our vision, creating healthy places and supporting the economy in an environmentally friendly manner. Key benefits to people in Oxfordshire will include:

- Increased ability to work from home, reducing the need for commuting and transport costs
- Real-time integrated public transport information
- Traffic sensors to capture data leading to safer and more efficient journeys
- Attracting high tech businesses to the area by facilitating good connectivity
- Facilitation of a Living Labs environment to trial new technology

Policy 38 – Oxfordshire County Council will promote fibre broadband connectivity for all new residential or business developments.

Policy 39 – Oxfordshire County Council will support delivery of District Council policies on fibre broadband provision as set out in relevant Local Plans.

Policy 40 – Oxfordshire County Council requires all civil engineering partners to ensure appropriate ducting for the use of fibre cabling, and that it is designed and laid during the construction of new, or during major upgrading schemes to existing, roads, footpaths or cycleways as appropriate.

5G

Developments with very high-speed mobile broadband (under the banner of 5G), also help to create a connected world. Improved mobile connectivity is an important consideration for reducing the need to travel, supporting emerging transport technologies and improving operation of the transport network.

5G is the new generation of wireless technology. It follows previous generations of mobile technology such as 3G and 4G. 5G is much faster than previous generations of wireless technology and also offers greater capacity, allowing thousands of devices in a small area to be connected at the same time⁵³.

This technology cannot be separated from the full-fibre subject. 5G depends on traditional mast-mounted equipment and also small cell deployment. Small cell technology is dependent on mobile transmitters, most of which require a fibre connection.

Why is this policy needed?

Oxfordshire County Council wants to develop 5G IoT applications across the county which will help provide practical improvements to the lives of our residents and enhance economic growth whilst assisting with delivery of the LTCP vision.

As 5G rollout across the county will take some years to achieve full coverage and there are still "not spots" of 4G coverage in some locations, it is also important that existing 4G services are improved and supported via the roll out of the Shared Rural Network initiative from central government and network operators.

What are the benefits for people in Oxfordshire?

The roll out of 5G across the county will help to support the deployment of Connected and Autonomous Vehicles (CAV) and the associated benefits. It will also enable more environmentally sustainable street lighting to be deployed.

A key benefit of 5G will be the ability to develop 5G IoT applications. These connected devices will enable new ways of monitoring traffic, air quality and other environmental factors. This will improve our management of the transport network, making everyday journeys more efficient and tackling areas of high air pollution.

The deployment of 5G and 5G IoT applications will also deliver non-transport benefits to people in Oxfordshire such as enabling remote health and social care capabilities, improving tourist attractions and supporting virtual reality applications.

Policy 41 – Oxfordshire County Council will work with district councils to promote proposals for the upgrading of existing or siting of new mobile infrastructure to provide faster, more reliable and more comprehensive coverage of both 4G and 5G mobile communications.

Policy 42 – Oxfordshire County Council will encourage new developments to integrate and support 5G infrastructure, in line with the Innovation Framework.

⁵³ <u>https://www.ofcom.org.uk/phones-telecoms-and-internet/advice-for-consumers/advice/what-is-5g</u>

Remote working

As discussed, improving digital connectivity to support remote working will help to achieve our vision for transport in Oxfordshire. Remote working reduces the need for residents to travel and so reduces the number of private vehicle trips, particularly at peak times. This will contribute to delivery of zero-carbon aspirations, improve air quality and free up road space for walking and cycling.

We have seen the rapid growth of flexible and remote working in recent years. This has been accelerated by the COVID-19 pandemic which demonstrated the capability for many people to work from home or local hubs.

We will continue to monitor the trends related to remote working; however, we expect that there will continue to be a growth in the proportion of people working remotely compared to pre-pandemic levels.

Why is this policy needed?

This policy seeks to capitalise on the improvements to digital connectivity and encourages remote working in order to reduce the need to travel.

We will continue to recognise the value of travelling and emphasise that it is important for those working at home to reach physical activity recommendations. Through a combination of other policies, we hope that increasingly, residents will choose to walk and cycle for other everyday journeys.

What are the benefits for people in Oxfordshire?

Reducing the number of car journeys will improve air quality and create more relaxing and welcoming streets. It will also help to improve road safety and free up road space for walking and cycling.

Remote working may also reduce the need for car ownership, which helps to free up space for other uses like green and communal space and will allow current parking to be repurposed as it becomes less needed.

Increased remote working will help to tackle congestion by reducing both the number of trips and the length of trips made. Work conducted on behalf of England's Economic Heartland predicts that if people who used to commute by car continue to work from home for two days per week, between 10% to 12% of peak hour traffic would be removed⁵⁴. This will improve journey times and further help to create attractive neighbourhoods. Flexible working patterns may also help to spread travel demand peaks, helping to manage the impacts of proposed growth on the transport network.

Policy 43 – Oxfordshire County Council will work with stakeholders to ensure high quality internet connectivity and other necessary facilities are provided to all residents in order to reduce the need to travel and support remote working.

⁵⁴ England's Economic Heartland: WFH Propensity & Capacity Release Model (2021)

Environment, carbon and air quality

Reducing carbon emissions and improving air and environmental quality across the county are essential for the health of Oxfordshire residents. It will also help to protect our rich and varied natural and historic environment.

As part of the LTCP we have set the target to deliver a zero-carbon Oxfordshire transport network by 2040. In order to contribute towards this target, it is firstly important for us as an organisation to consider how we can contribute to reducing emissions.

A key way in which we can do this is by considering embodied carbon in our decision making processes.

Embodied carbon

Embodied carbon is the carbon footprint of a material⁵⁵. It includes considering all of the CO₂ emissions related to the manufacturing, transporting, maintenance and disposal of the material.

Embodied carbon is particularly relevant to the delivery of transport infrastructure schemes. All of the decisions we make as part of transport infrastructure schemes can have an impact of reducing carbon.

Therefore, we will include consideration of embodied carbon as a requirement in future transport projects. This will ensure the carbon implications of a decision are assessed and will help us to make decisions that seek to manage and minimise carbon emissions.

Why is this policy needed?

In order to deliver a zero-carbon Oxfordshire transport system, it is important for us to lead the way and consider how we can go about our work in a way that reduces emissions.

Embedding an assessment of embodied carbon to future transport schemes is a key way we can do this and will ensure that all our decisions contribute towards reducing carbon emissions.

What are the benefits for people in Oxfordshire?

Reducing the carbon emissions from our transport schemes will contribute to our ambitions for zero-carbon transport network and reduce our contribution to climate change. It will also help to improve air quality, improve public health and create healthier places.

Policy 44 – Oxfordshire County Council will assess, manage and minimise embodied and operational carbon in transport infrastructure projects. We will work with contractors to source local and recycled materials, use less carbon-intensive methods, and generate less waste.

⁵⁵ Circular ecology

Clean Air and Zero Emission Zones

In Oxfordshire transport is responsible for producing approximately 36% of all emissions in the county⁵⁶. This is a larger proportion of greenhouse gas emissions than the national average of 27%⁵⁷.

Total CO₂ emissions in the county have declined by 27% since 2008, despite a 7.6% population increase over the same period. However, transport emissions have only declined 1.9% across the same time period.

Air pollution explainer

Air pollution is a mix of particles and gases of both natural and human origin. The main components of urban air pollution are particulate matter (PM) and nitrogen dioxide (NO₂). Road transport is the largest source of NO₂ and fourth largest source of PM⁵⁸. Currently, there is no clear evidence of a safe level of exposure.

Poor air quality is the largest environmental risk to public health in the UK. Long-term exposure to air pollution can cause chronic conditions such as cardiovascular and respiratory diseases as well as lung cancer, leading to reduced health, wellbeing and life expectancy⁵⁹.

Short-term exposure to elevated levels of air pollution can also cause a range of health impacts, including effects on lung function, exacerbation of asthma and increases in respiratory and cardiovascular hospital admissions.

In Oxfordshire, it was estimated that 3,578 years of healthy life were lost due to air pollution in 2017⁶⁰. Research by King's College London has found that roadside air pollution in Oxford stunts lung growth in children by 14.1%⁶¹.

Whilst we are aiming for walking, cycling, public and shared transport to be the natural first choice for journeys, we recognise that cars will still be a part of Oxfordshire's transport system.

It is therefore crucial that we encourage these to be zero-emission to contribute to our zero-carbon aspirations and improve health. We have included strong polices that seek to promote zero-emission vehicles before internal combustion engine (ICE) vehicles.

The first policy to promote zero-emission vehicles is investigating the use of Clean Air Zones (CAZs) and Zero Emission Zones (ZEZs). CAZs and ZEZs will be important tools to reduce road transport emissions in Oxfordshire.

A CAZ is an area where vehicles with higher tailpipe pollutant emissions are restricted or charged for access. A ZEZ is an area where all vehicles except those with zero tailpipe emissions are restricted or charged.

⁵⁶ University of Oxford Transport Studies Unit: Pathways to a zero-carbon Oxfordshire

⁵⁷ UK Government: Transport Decarbonisation Plan

⁵⁸ https://www.gov.uk/government/publications/health-matters-air-pollution/health-matters-air-pollution

 ⁵⁹ https://www.gov.uk/government/publications/health-matters-air-pollution/health-matters-air-pollution
 ⁶⁰ Oxfordshire Health and Wellbeing Joint Strategic Needs Assessment 2020

⁶¹ Kings College London: Personalising the Health Impacts of Air Pollution – Summary for Decision Makers, 2019

Case Study – London ULEZ and Birmingham CAZ

The London Ultra Low Emission Zone (ULEZ) reduced nitrogen dioxide pollution by an estimated 29% after the first six months, compared to a scenario where there was no ULEZ. Modelling for the Birmingham Clean Air Zone indicates an average 12% reduction in nitrogen dioxide concentrations at the most polluted locations after the scheme has been in place for two years.

In addition to the core restrictions or charges, CAZs and ZEZs may also include supporting traffic management, sustainable transport or behavioural change schemes, electric vehicle charging infrastructure or funding to help individuals and businesses to upgrade their vehicles.

Why is this policy needed?

Oxfordshire's air pollution comes from a variety of sources, and the mix of sources varies significantly by location. For example, across Oxford city as a whole, road transport accounts for approximately 40% of NOx (nitrogen oxide) emissions and around 10% of particulate matter emissions. However, at roadside locations in the county with heavy traffic, road transport accounts for as much as 75% of NOx and 20% of particulate matter emissions.

Reducing exhaust emissions from road transport could therefore significantly reduce exposure to air pollution in the county, both close to busy roads and more widely, and CAZs and ZEZs could play a helpful role in this.

What are the benefits for people in Oxfordshire?

CAZs and ZEZs improve air quality and reduce carbon emissions. They may also reduce traffic levels and noise. These schemes will therefore support the council's wider public health and healthy place shaping objectives and our goal of achieving a zero-carbon transport network by 2040.

CAZ and ZEZ schemes could also help reduce carbon dioxide and other greenhouse gas emissions from transport that contribute to climate change

Policy 45 – Oxfordshire County Council will continue to implement the Zero Emission Zone in Oxford city centre and will investigate phased expansion of the ZEZ to cover the rest of Oxford.

Policy 46 – CAZ and ZEZ schemes will be investigated for other parts of Oxfordshire where traffic emissions are contributing significantly to air pollution problems.

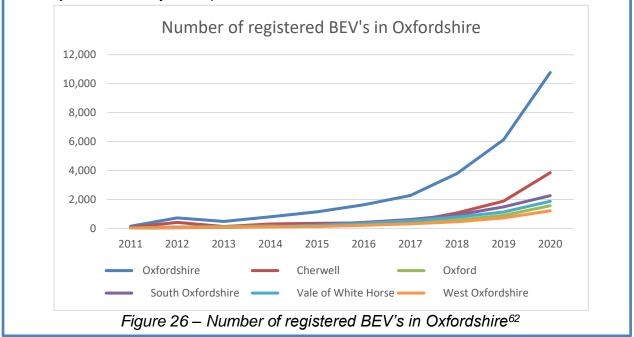
Zero emission vehicles

The UK government has set out its ambitions to end the sale of new petrol and diesel cars by 2030. From 2035, all new cars and vans must be Zero Emission Vehicles (ZEV). A Zero Emission Vehicle is defined as one which emits 0g of carbon dioxide from the tailpipe per kilometre travelled and typically refers to Battery Electric Vehicles (BEVs) and Hydrogen Fuel-Cell Vehicles (FCEV).

Battery Electric Vehicles explainer

BEVs are the most commonly available ZEVs. BEVs include cars, motorcycles, scooters, buses and trucks. Large BEVs such as buses and medium/large trucks are less common, but development is ongoing, and vehicles of this type are likely to become more common on Oxfordshire's roads over the coming years.

In the short to medium term, electric vehicle charging infrastructure is the most pressing requirement. In 2020 there were over 3,800 BEVs registered in Oxfordshire, and by 2030 we may see up to 80,000 on Oxfordshire's roads.



ZEVs are likely to form an important component of achieving the vision for a zerocarbon Oxfordshire transport system. Where road transport cannot be avoided, ZEVs significantly reduce emissions of carbon, nitrogen oxides and other pollutants, both at the tailpipe and upstream in the energy system.

Comprehensive, accessible and efficient charging and fuelling infrastructure is essential in enabling the rapid adoption of ZEVs. As the local transport authority, Oxfordshire County Council can support the transition by making sure that ZEV infrastructure is integrated into developments and transport infrastructure.

The County Council can also help to ensure that the deployment of charging and refuelling infrastructure is deployed in a fair and affordable way to support all communities.

Case study - Oxfordshire Electric Vehicle Infrastructure Strategy

Oxfordshire County Council, along with our partners in the District and City Councils, have developed the Oxfordshire Electric Vehicle Infrastructure Strategy⁶³ (OEVIS), which sets out 17 policies and associated key actions for the short term (2020-2025).

⁶² Department for Transport: Battery Electric Vehicles licensed at the end of the quarter by upper and lower tier local authority 2, United Kingdom from 2011 Q4

⁶³ Oxfordshire Electric Vehicle Infrastructure Strategy

To date the OEVIS has been adopted by Oxfordshire County Council, Cherwell District Council, West Oxfordshire District Council, South Oxfordshire District Council and the Vale of White Horse District Council.

Key policy areas of the OEVIS are the standards for BEV charging infrastructure in new developments and in infrastructure assets such as highways and car parks which should be applied to the planning of new developments and infrastructure, so that they are future-proofed for the growth of BEVs.

Hydrogen fuel-cell vehicles are less common at present, and the scale of their role in the future zero-carbon transport system is uncertain. However, infrastructure for fuelling FCEVs must also be considered to support their deployment as the technology becomes more readily available. Oxfordshire County Council is currently developing a hydrogen strategy, which will provide further insights into the requirements for integrating FCEVs into the transport system.

Our District and City councils may also produce their own strategies and delivery plans to support ZEVs. For example, Oxford City Council are currently working an Electric Vehicle Strategy. Supporting the delivery of these strategies will also be critical to supporting the uptake of ZEVs.

Why is this policy needed?

As technology develops, ZEVs of all types will continue to require appropriate infrastructure to ensure they can play their role in decarbonising road transport. This will include the provision of new charging infrastructure as well as retrofitting existing developments, car parks and roads.

Further development is required to develop a longer-term strategy for ZEVs, which takes into account future technology and larger vehicle classes. Oxfordshire County Council will continue to monitor and support the development of ZEV infrastructure, to ensure that Oxfordshire's infrastructure meets user needs now and in the future.

What are the benefits for people in Oxfordshire?

Futureproofing development and infrastructure now will help to avoid costly and complex retrofitting of infrastructure to meet the recharging or refuelling needs of ZEVs and their users in the years to come.

Future-proofed ZEV infrastructure will also help to ensure ZEVs can fully integrate into the development of the future energy system, acting as energy storage units to support the grid in times of high demand and allowing greater integration of renewables.

By supporting the integration of ZEVs and ZEV infrastructure into Oxfordshire's transport system, we will deliver a zero-carbon transport system and the associated benefits for health such as improved air quality described previously.

Policy 47 – Oxfordshire County Council will, in association with district councils, integrate the Oxfordshire Electric Vehicle Infrastructure Strategy into the planning process, ensuring that new developments and infrastructure make appropriate

future-proofed provision for EV charging infrastructure in line with the requirements of the strategy.

Policy 48 – Oxfordshire County Council will develop a longer-term strategy to meet the infrastructure requirements of ZEVs of all propulsion types and classes, integrating these into planning of developments and infrastructure to support the vision for Oxfordshire's zero-carbon transport system.

Policy 49 – Oxfordshire County Council will support the delivery of ZEV strategies developed by our District and City councils.

Green infrastructure

Oxfordshire has a rich and varied natural and historic environment, which makes it an attractive place to live, visit and work. The county contains three Areas of Outstanding Natural Beauty (AONB) located wholly or partly within Oxfordshire, 111 Sites of Special Scientific Interest (SSSI) and 4 National Nature Reserves (NNRs). Oxfordshire also has a rich heritage and archaeological resource.

However, transport and the associated emissions are having negative impacts on this natural and historic environment. Transport emissions can have a corrosive impact on buildings and also damage natural habitats. Transport also has significant impacts on biodiversity through ecosystem destruction and fragmentation.

Improving air quality will help to protect our natural and historic environment. There are also opportunities to develop green infrastructure to contribute towards delivery of our vision and tackle some of the issues outlined previously. Green infrastructure (GI) is a network of multi-functional green space and other green features, urban and rural, which can deliver quality of life and environmental benefits.

GI includes parks, open spaces, public rights of way, playing fields, roadside verges, woodlands – and also street trees, allotments, private gardens, green roofs and walls, sustainable drainage systems (SuDS) and soils. It includes rivers, streams, canals and other water bodies, sometimes called 'blue infrastructure'.

Developing GI adjacent to infrastructure has the potential to deliver many ecosystem services. For example, road and railway verges and canal banks form important wildlife corridors. GI can also help to increase transport infrastructure's resilience to extreme weather events and natural disasters.

Why is this policy needed?

The protection, maintenance and enhancement of GI is required in Oxfordshire if we are to deliver our vision for air and environmental quality, healthy places and increased walking and cycling. The GI network is multi-functional and a core part of Oxfordshire's 'living landscape' of attractive and healthier places.

What are the benefits for people in Oxfordshire?

The key features of GI are that it is a network of integrated spaces and features, not just individual elements; and that it is 'multi-functional' – it provides multiple benefits simultaneously. These benefits can be to:

• Support people's mental and physical health

- Encourage walking and cycling
- Cool urban areas during heat waves
- Attract investment
- Reduce water run-off during flash flooding
- Carbon storage
- Support ecology
- Provide sustainable drainage

Policy 50 - Oxfordshire County Council will embed the protection, maintenance and enhancement of Green Infrastructure (GI) into relevant guidance and decision-making processes in order to improve connectivity of the GI network, its environmental and community value.

Network, parking and congestion management

Oxfordshire County Council as the highway and streetworks authority is responsible for a range of management functions. This includes working to manage congestion, highways infrastructure and on-street parking.

All of these functions will play a role in helping to deliver our vision and encouraging the use of walking, cycling, public and shared transport. It is important that our transport user hierarchy is reflected in these management functions to complement the policies outlined previously.

Many of the policies in this document have outlined incentives to make alternatives to the private car more attractive. However, there may also be situations where it is necessary to actively discourage private vehicle use. There are various management tools available to do this that may be needed in some parts of the county.

Alongside managing the existing network, Oxfordshire County Council are also responsible for overseeing the delivery of new highways infrastructure. Whilst our priority is on reducing car use and the need to travel, we recognise that in some cases new roads, or widening roads and junctions may be necessary, to ensure a reliable and effective transport network.

However, we have found that road schemes often generate new demand and quickly reach capacity again. It is therefore not a sustainable long term solution for Oxfordshire's transport network. As part of this chapter, we have outlined a new approach to the development of road schemes to ensure they contribute towards delivery of our vision and do not reinforce traditional transport planning approaches.

Case study – Connecting Oxford

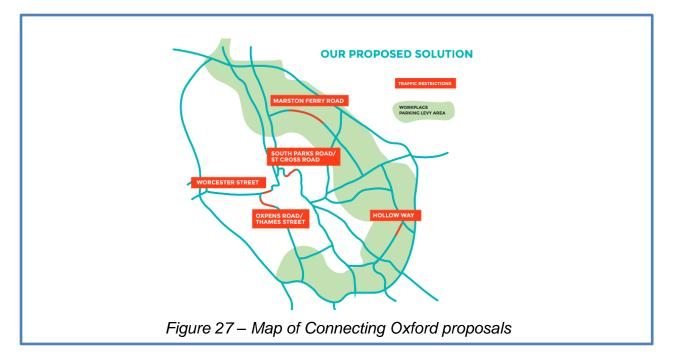
We are already conducting some of the work proposed in this chapter through the Connecting Oxford programme. The Connecting Oxford proposals were agreed by Oxfordshire County Council and Oxford City Council cabinets in January 2020.

Connecting Oxford has three key components:

- A better, faster and more comprehensive public transport network.
- A complete, high-quality, spacious walking and cycling network.
- Reclaiming road space from vehicles to provide more spaces for buses and people walking or cycling.

In order to achieve this the plan proposes new traffic restrictions in the city centre and eastern arc and a workplace parking levy around part of the Eastern Arc of Oxford. These will be supported by a range of schemes across Oxford.

Work on aspects of Connecting Oxford has already started. The aim is to have the workplace parking levy and traffic filters in place from 2023.



Network management

The core purpose of network management is to tackle congestion and ensure the safe, free-flowing movement of traffic, people and freight across the Oxfordshire road network. However, it also has the potential to influence travel choices by prioritising public transport, walking and cycling.

Network management explainer

The Traffic Management Act (2004) places a duty on the council as highways authority to reduce and manage congestion and to collaborate effectively with other traffic authorities to achieve this. Oxfordshire County Council is also responsible for ensuring a co-ordinated approach to maintaining public safety through approval of all works on the public highway.

Our key network management objectives are to:

- Promote economic activity in and through the county.
- Enable access to employment, leisure and educational facilities for all.
- Reduce traffic congestion, air and noise pollution.
- Reduce accidents and promote public safety.

The UK government is proposing to review the Network Management Duty and statutory guidance, to reflect more clearly the current imperatives of decarbonisation, encouraging healthier forms for transport and emphasis on technology⁶⁴. The County Council will need to respond positively to changes in law where applied to prioritise and facilitate walking, cycling and public transport movement.

Network management plays a key role in monitoring and managing traffic on all parts of the network, from strategic routes such as the M40 and A34 to local roads and town centres. It is important to balance the requirements of all communities and

⁶⁴ Department for Transport: Traffic Management Act 2004: network management to support recovery from COVID-19

stakeholders in decisions which affect Oxfordshire residents' ability to access employment, social and educational facilities.

Why is this policy needed?

Car traffic has increased since the COVID-19 restrictions were relaxed in July 2021 to levels close to those experienced before the pandemic. Furthermore, housing and employment growth in the county could lead to even higher levels of traffic unless more trips are made by walking, cycling, public or shared transport modes. As a result, it is important to manage the network efficiently, to avoid greater levels of congestion.

What are the benefits for people in Oxfordshire?

Effective network management brings about benefits for residents, promoting connectivity to employment, leisure and education facilities, and reducing the impact of roadworks, accidents and incidents on the network.

The prioritisation of walking, cycling and public transport will make journeys by these modes easier and more attractive. Encouraging these modes will in turn help deliver our vision and the associated benefits to health and wellbeing.

The deployment of advanced technologies allows the public to plan their journeys more effectively, for example providing real time travel information via social media and satellite navigation systems.

Network management can also act as a hub for transport pollution monitoring, publicising where roads exceed legal thresholds, and providing real time information services which help the public to make more sustainable travel choices.

Policy 51 – Network management will be undertaken as part of an integrated approach, utilising emerging technologies to maximise its ability to tackle congestion issues in the county.

Policy 52 – Network management will continue to work closely with all stakeholders, partners and communities to minimise the adverse impact of disruptions on the entire road network within Oxfordshire and beyond.

Policy 53 – Network management will balance the needs of all network users, irrespective of location, whilst promoting and prioritising walking, cycling and public transport at every opportunity.

Asset management

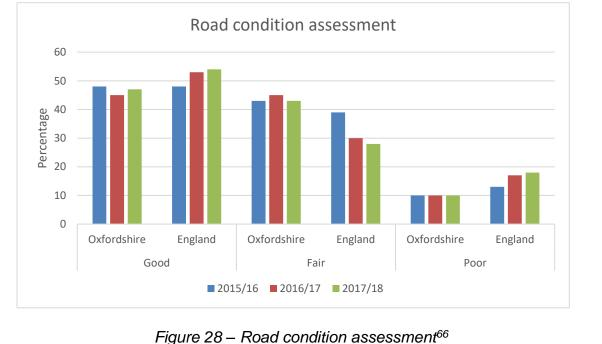
Oxfordshire County Council, as the highway authority, is also responsible for the maintenance of all carriageway, footway, verges, trees, structures and other infrastructure within the highways boundary excluding motorways and trunk roads.

A well-maintained transport network is vital to the economic, social and environmental wellbeing of Oxfordshire. We seek to deliver an efficient and effective approach to the management of infrastructure assets through longer-term planning. Good maintenance is also important for encouraging walking and cycling. Cycling and other micro-mobility modes, such as e-scooters, are more at risk from surface defects. Effective maintenance helps to protect vulnerable road users and create attractive, accessible environments for walking and cycling.

Highway maintenance explainer

Oxfordshire County Council manages 2,994 miles of road network in the county. The network is made up of A roads (15%), B roads (10%) and C or unclassified roads (75%)⁶⁵. The high proportion of C and unclassified roads, which are often not built to modern standards and in rural areas, makes highway maintenance a challenge. The A34, M40 and A43 are managed and maintained by National Highways.

47% of roads in Oxfordshire are assessed as being in 'Good' condition, this is lower than the national average of 54%. However, Oxfordshire has fewer roads in 'Poor' condition than the national average (10% compared to 18%) and significantly more roads in 'Fair' condition than the national average (43% compared to 28%)



riguro 20 - Roda contanion acceso

Why is this policy needed?

Oxfordshire County Council is committed to making the best use of its budgets and advocates an asset management approach for the maintenance of its highway network, in order to help deliver the best long-term outcomes for local communities.

What are the benefits for people in Oxfordshire?

A well-maintained highway network is key to future economic prosperity and the quality of life. This is because highways assets provide access to jobs, services, schools and allow for the delivery of goods to industry and retail.

⁶⁵ Oxfordshire County Council: Highway Maintenance Factsheet Summer 2018

⁶⁶ Oxfordshire County Council: Highway Maintenance Factsheet Summer 2018

Good maintenance will also protect vulnerable road users, improve accessibility and help residents to feel safe when walking or cycling, thereby contributing towards delivery of our vision.

Policy 54 – Oxfordshire County Council will develop and operate a formalised asset management approach in line with industry best practice to ensure the optimal use and direction of the county council's resources in maintaining the local road network and assets for the benefit of current and future users.

Policy 55 – Oxfordshire County Council will adopt a whole life cost approach to maintaining the local road network that, as far as practicable within available budgets, reflects both the structural need of the assets, the strategic importance of the route and local priorities.

Policy 56 – Oxfordshire County Council will prioritise available resources for maintenance interventions and treatment choices using a risk-based approach taking account of the safety and needs of different user-groups, network hierarchy, hierarchy of modes, and levels of use, network condition, customer expectations, environmental impact, and the implications of approved and anticipated developments.

Policy 57 – Oxfordshire County Council will develop long-term, sustainable, rolling programmes of work to ensure greater value for money by allowing investment decisions to support strategic priorities and provide better coordination with other work programmes and projects; and use the most cost-effective maintenance treatments at the right time to maximise the life of the asset.

Parking management

The county council is responsible for the management of a range of parking functions. This includes considering modes such as bicycles and motorcycles, as well as private motor vehicles.

The management of parking is an effective way to tackle congestion and its negative consequences. It is also an essential factor affecting the convenience and subsequent attractiveness of different transport modes.

The availability of free or low-cost parking at destinations is a major factor in generating car journeys. Reducing and restricting car parking availability and introducing parking charges are therefore essential measures in helping to deliver our vision.

Why is this policy needed?

Parking management is an important transport planning tool, enabling us to influence how people may choose to travel, with the aim of encouraging them to use more sustainable forms of transport, including Park and Ride facilities.

We also recognise the importance of providing blue badge parking to enable those who are less mobile to access key facilities and services where they are less accessible by public transport, walking and cycling. If left unmanaged, parking would soon become disruptive to the transport networks and services, as people would park for convenience, rather than considering other people's needs. This could lead to increased pressures on neighbourhoods, and movement could be affected to the detriment of road safety. There could also be an impact on emergency service response times.

We also need to make alternatives to the private care more attractive. Parking is a key part of this and can help to make alternative modes just as convenient, if not more convenient than the private car. This policy will ensure the parking requirements of all modes of transport are considered.

What are the benefits for people in Oxfordshire?

Ensuring that the parking requirements of all modes of transport are considered will help to create a more balanced transport system. It will make journeys more convenient and enable people to move around the county without the need to rely on private cars.

Alongside reducing and restricting car parking availability, this will contribute to reduced reliance on private cars and delivery of our vision and the associated benefits for health, well-being and air quality. The removal of car parking spaces will also help us to create more attractive places for residents to live. This includes freeing up space for cycle parking, greenery or seating.

Policy 58 – Oxfordshire County Council will ensure the parking requirements of all modes of transport are considered, in line with our transport user hierarchy. We will work to embed our parking guidance (Appendix 3) into relevant guidance and decision making processes and progress the associated actions.

Policy 59 – Oxfordshire County Council will take measures to reduce and restrict car parking availability. As part of developing LCWIPs and in LTCP area strategies, the following measures will be assessed:

- Introduce parking charges in Council-managed town centre car parks.
- Introduce parking costs for businesses such as a workplace parking levy.
- Introduce on-street restrictions and control such as double and single yellow lines via decriminalised parking enforcement powers.
- Control on-street parking in neighbourhoods via Controlled Parking Zones (CPZs).

Parking enforcement

One of the key objectives of managing the highway network is to manage traffic congestion. The enforcement of parking restrictions plays an important part in effective traffic management and improving traffic flow.

The effective enforcement of parking restrictions is also essential if we are to implement the management measures outlined in the previous policy and deliver the associated benefits.

From November 2021, we will expand civil parking enforcement to cover all Oxfordshire districts. This means parking offences in those areas typically enforced by the police become the responsibility of Oxfordshire County Council.

The expansion of decriminalised parking enforcement powers will allow us to expand the use of neighbourhood CPZs and support measures to tackle pavement parking.

Why is this policy needed?

Our approach to enforcement aims to balance the needs of all road users, at a time when demands continue to increase. The key objective is to maintain an appropriate balance between the needs of residents, visitors, businesses and access for disabled people, thereby contributing to the county's economic growth and success.

We will also apply for the powers to enforce pavement parking which is a hazard and barrier to people walking. It also adversely affects vulnerable protected groups, including those with visual impairments, those using mobility aids, those in wheelchairs, those needing the help of a carer or parents with pushchairs.

To ensure our policies and objectives are aligned with shared priorities of city and district councils, we will work in partnership through officer and member lead working groups. Further information about parking governance can be found in Appendix 3.

What are the benefits for people in Oxfordshire?

The effective enforcement of parking restrictions will be an essential part of parking management and delivering the benefits outlined in the previous policy such as improving road safety in neighbourhoods and making alternatives to the private car more attractive.

Parking enforcement will also support effective traffic management, helping to improve everyday journeys and tackle issues such as congestion and air quality.

Policy 60 – Oxfordshire County Council will maintain strategic partnerships with the District and City Councils to ensure a joined-up approach to enforcement and car parking management.

Policy 61 – Oxfordshire County Council will work to tackle pavement parking by:

- Applying for the powers to enforce pavement parking with support of district authorities
- Supporting enforcement to ensure that all footways (pavements) are clear of pavement parking, except where legally marked out
- Taking measures to reduce parking pressures on road space which result in pavement parking, such as CPZs.

Demand management

If we are to achieve our vision, there may also be situations where it is necessary to actively discourage private vehicle use. This may include consideration of demand management measures to help tackle local traffic and the associated issues.

These measures are closely related to the management functions we have outlined in this chapter. Demand management could include traffic reduction schemes, traffic filters, road user charging, workplace parking schemes, changes to the availability or price of parking and low traffic neighbourhoods.

Why is this policy needed?

Encouraging more walking, cycling, public and shared transport is the key principle underpinning much of the LTCP. The previous chapters of the LTCP have outlined a number of policies that will help to improve the attractiveness of these modes.

However, these measures alone are unlikely to be enough. Therefore, some measures will be required that directly discourage private vehicle use.

Any demand management schemes are carefully considered, with engagement with our district councils, local businesses and local residents during development. We will work to ensure that any scheme is coordinated with other measures to provide viable alternatives to the car and increase their effectiveness.

What are the benefits for people in Oxfordshire?

Whilst demand management would make private car use less attractive in the short term, it could form an important part of helping to deliver our vision. Reducing private car use is essential to delivering many of the benefits outlined elsewhere in this document such as improved air quality, reduced noise and the creation of more welcoming places to live and spend time.

Similarly, reducing private vehicle use will further help to create safe, attractive environments for walking and cycling, enhancing delivery of the associated benefits described elsewhere.

Policy 62 – Oxfordshire County Council will investigate demand management measures, where appropriate, in order to discourage private vehicle use, engaging with key stakeholders during the development of any schemes.

Road schemes

As highlighted in the introduction to this chapter, Oxfordshire County Council is also responsible for overseeing the delivery of new highway infrastructure. There are situations where new roads, or widening roads and junctions may be necessary, but this is not a sustainable long term solution because we have found that road schemes often generate new demand and quickly reach capacity again

There is substantial national and international evidence of motor traffic 'disappearance', when road capacity is reduced, particularly where there are viable alternatives and in areas of excessive demand on road space.

Traffic 'disappearance' research shows that large percentages of motor traffic are not just displaced to other roads, but 'disappear' through a range of behavioural changes. These changes achieve the same objectives in ways that do not require car travel, for example changing mode or pooling journeys.

However, there are examples where road schemes may be required and will deliver improvements. This includes where access is needed to new developments or where the existing road is unsafe.

We will always require careful modelling for major schemes to ensure that the likely effects on the wider network are fully understood. To ensure that any road schemes

align with our transport vision, we will take a 'decide and provide' approach rather than the traditional 'predict and provide' approach.

Predict and provide

The predict and provide approach to transport planning uses past or historical traffic and socio-economic trends to determine the future need for infrastructure. Traditionally, transport planning has used this approach to forecast the transport needs of the future.

However, this approach largely replicates and reinforces the status quo. With the changes to transport that are arising due to digital connectivity, new transport modes, the COVID-19 pandemic and the need to achieve a zero-carbon transport system, there is an increasing risk that infrastructure is provided that does not meet or shape the transport needs of the future⁶⁷.

Decide and provide

The decide and provide approach to transport planning decides on the preferred future and then provides the means to work towards that which can accommodate uncertainty. This offers the opportunity for more positive transport planning and helps implement a transport user hierarchy by considering walking and cycling up-front⁶⁸.

Why is this policy needed?

Ensuring that Oxfordshire's transport network remains reliable and effective is key to supporting the local economy and everyday journeys. Some road capacity enhancements may be required to enable this.

It is important that a 'decide and provide' approach is taken during the development of new schemes to ensure that they contribute towards delivery of our vision and do not reinforce traditional transport planning approaches.

What are the benefits for people in Oxfordshire?

Delivering road capacity enhancements, where appropriate, will help to tackle congestion and pollution providing benefits to health and everyday journeys. It will also support the economy and ensure the county remains an attractive place to work and live.

Adopting a decide and provide approach to planning new infrastructure will mean that any road capacity enhancements align with our transport user hierarchy, prioritising the most space efficient modes of walking, cycling and public transport. This will help to create attractive environments for residents to walk and cycle in and deliver the associated benefits.

The decide and provide approach will also help us to deliver infrastructure that caters for future transport needs.

⁶⁷ TRICS Decide and Provide Guidance 2021

⁶⁸ TRICS Decide and Provide Guidance 2021

Policy 63 – Oxfordshire County Council will adopt a decide and provide approach to manage and, where appropriate, develop the county's road network to reduce congestion and minimise disruption and delays.

Policy 64 – Oxfordshire County Council will assess opportunities for traffic reduction as part of any junction or road route improvement schemes.

Smart infrastructure

It is possible to improve the effectiveness of the management functions outlined in this chapter through the use of smart infrastructure. This will help to enhance the benefits outlined previously and further contribute to delivery of our vision.

Smart infrastructure includes both physical and digital infrastructure, which provides the capacity to use a feedback loop of data to provide evidence for informed decision-making.

Truly smart infrastructure should be able to respond intelligently to environmental changes, such as levels of demand and inputs from other infrastructure, in order to facilitate improved performance. This can work on a number of different levels:

- 1. At its most basic, smart infrastructure can monitor use and performance information which can then be used by people to make design or operational decisions or improvements.
- 2. At the next level, it might also process the data and present it to human operators to take decisions.
- 3. At the highest level, it uses the collected data to take action without human intervention.

Smart Infrastructure

Smart Infrastructure refers to the application of digital technology to our physical assets. This offers the potential to use our assets more intelligently and enables us to get more from existing assets. We can therefore improve our understanding and decision making⁶⁹.

In transport terms, examples of smart infrastructure could include smart parking sensors, which provide live parking capacity data; traffic signals which can respond to levels of congestion and prioritise sustainable transport modes and transport volume monitoring sensors which can provide information on the use of different modes, journey time or tracking data.

All the elements which support or can interact with these kinds of use cases, such as the connectivity (e.g. 5G), platforms undertaking analysis of data collected and connected devices which interact with sensors (e.g. Connected and Autonomous Vehicles (CAV) or smart phones) also constitute smart infrastructure.

⁶⁹ https://www-smartinfrastructure.eng.cam.ac.uk/system/files/documents/the-smart-infrastructure-paper.pdf

Why is this policy needed?

Smart infrastructure can support and improve our network management ability. It can also help to facilitate more efficient use of transport networks and support easier deployment of CAV's.

Without a clear and comprehensive understanding of how the transport networks are being used, they will be inefficiently used and managed. Smart infrastructure can therefore help to facilitate use of alternatives to car, as well as better managing the traffic which is generated.

The better understanding of transport that smart infrastructure can provide will also help to inform future policies, making them more tailored and effective to the needs of all road users. This is especially important in the wake of COVID-19, when future travel trends are uncertain, and with new modes of transport emerging such as CAV.

What are the benefits for people in Oxfordshire?

Improved monitoring and management of transport brings about benefits for residents, making journeys easier, quicker and more seamless. The information gathered by smart infrastructure can often be used by consumer apps to help people plan their journeys, how long it will take and if there are issues along their route.

This empowers people to make more informed decisions about, timing, route or transport modes, as well as potentially opening up more options to travellers of different kinds, including those experiencing disabilities.

Policy 65 – Oxfordshire County Council will securely allow access to data feeds from smart sensors for use by relevant 3rd parties to facilitate MaaS and journey planning applications providing a service to Oxfordshire travellers.

Policy 66 – Oxfordshire County Council will deploy appropriate smart sensors within transport infrastructure, following the guidance in the Innovation Framework.

Policy 67 – Oxfordshire County Council will provide development with guidance on deployment of smart infrastructure as part of the Innovation Framework.

Policy 68 – Oxfordshire County Council will seek to ensure easy inter-operability of smart assets, including with existing assets where possible.

Innovation

The previous chapter began to highlight ways in which technology can improve the way in which we operate and contribute towards delivery of our vision. This chapter builds on this and identifies other innovations which will help us to make walking, cycling, public and shared transport more attractive.

There have also been a number of innovations in the transport industry in recent years. It is important that we consider these changes, how to harness them and prepare for future changes.

We recognise that technology alone will not solve many of the challenges identified. However, we believe technology can play a role in contributing to our ambitions and addressing some issues. It is also important to ensure our transport system is fit for the future and able to accommodate technological changes.

Innovation explainer

Innovation is a term which could potentially mean a number of things depending on context. For the purposes of the LTCP, 'innovation' refers to anything which is new, or being applied in new ways or contexts to traditional approaches. This can range from new technologies through to new processes or approaches.

Passenger micromobility

One recent form of innovation that can help to support our walking and cycling ambitions is passenger micromobility. Micromobility refers to a range of small, lightweight vehicles operating at speeds typically below 15 mph and driven by users personally⁷⁰.

Micromobility can be thought of as forms of transport that can occupy space alongside bicycles⁷¹. Practically, in most areas today, micromobility means shared scooters and bicycles. It can also include private e-scooters, rollerblades and 'hoverboards'.

As micromobility is an emerging sector we will monitor the impacts of new modes. This includes ensuring issues caused by new modes are effectively managed and making sure less active micromobility modes don't detract from more active ones. Ultimately, we hope that micromobility will become embedded as part of the wider individual and public transport system.

Case study - Oxford E-scooter trial

An e-scooter trial was launched in Oxford in February 2021 in partnership with Swedish e-scooter operator Voi Technology. This follows the government's decision to legalise rental e-scooters in 2020.

As part of the trial over 200 e-scooters were available for hire in the Headington, Marston and Eastern Arc areas of Oxford. Rental scooters could use roads and cycle lanes within the trial area but are banned on pavements.

⁷⁰ https://www.itdp.org/multimedia/defining-micromobility/

⁷¹ https://www2.deloitte.com/us/en/insights/focus/future-of-mobility/micro-mobility-is-the-future-of-urban-transportation.html

Scooters could be unlocked via a smartphone app and cost £1 to unlock and then 20p per minute of usage. There were also special rates for students, and those on low incomes and Voi offered free rides to NHS and emergency service staff.

The trials finished in September 2021. Voi and Oxfordshire County Council are now evaluating the data based on previously agreed-upon terms. The DfT will evaluate all the trials separately through its own monitoring and evaluation exercise. We will publish a report on the County Council <u>website</u> about the future of the programme.



Figure 29 – Photo of a Voi e-scooter in Headington

Why is this policy needed?

Making cycling a natural first choice for everyone is also about making it simple to access a bicycle. The availability of shared bicycles and e-bikes will help to make cycling a convenient option for all residents. Simple, low cost access to e-bikes will also open this mode up to a wider range of people, including those with disabilities.

This has been demonstrated in CoMoUK's annual bike share report which found that 55% of bike share users said that bike share was their catalyst to start cycling again after an absence of at least a year, an increase from 44% last year⁷².

Similarly, access to shared e-scooters will increase the transport options available and contribute towards reducing private vehicle use.

What are the benefits for people in Oxfordshire?

Micromobility can help to improve access to bicycles for residents. More people cycling will deliver the health and environmental benefits outlined previously. It will also help to unlock more town for more people, addressing equality issues.

⁷² https://como.org.uk/wp-content/uploads/2021/03/CoMoUK-Bike-Share-Survey-2020.pdf

Passenger micromobility can be seen as an extension of the public transport system. A good public transport experience means catering for the whole journey. Micromobility helps to achieve this by providing a convenient, sustainable transport solution for last mile-journeys.

This will increase the travel choices available and improve everyday journey experiences. It will also help to reduce reliance on private cars and make the most of existing space creating more welcoming places for people.

Policy 69 – Oxfordshire County Council will seek to manage, monitor and support the use of passenger micromobility in order to compliment the wider active and public transport network.

Shared mobility

Shared mobility is another form of innovation that will help us to deliver our goals such as a reduced private car use and improved air quality. Shared mobility refers to vehicles which are used collectively by owners rather than owning them.

There are a range of services covered by shared mobility including car clubs, shared cars, carpooling, Demand Responsive Transport and micromobility. We have developed a policy primarily focused on car based services.

There has been a growth of shared car services in recent years and they are playing an increasingly large role in how residents travel. If well managed and integrated as part of a wider public transport system, they have the potential to reduce car ownership and increase connectivity, particularly for those unable to walk or cycle.

A key element of car sharing is its ability to support road space reallocation. As highlighted in previous sections, we need to reduce the dominance of the private car and improve the human experience of being on streets. In combination with other measures, car sharing will help to do this by reducing the number of vehicles on our streets and allowing more space for people to walk and cycle in.



Figure 30 – Car sharing station in Bremen⁷³

⁷³ Michael Glotz-Richter - http://stars-h2020.eu/2018/04/11/bremen-a-city-in-love-with-car-sharing/

Why is this policy needed?

We recognise that cars will still be required for some journeys and so the provision of zero-emission shared cars and the appropriate charging or fuelling infrastructure to support them, will increase access to these vehicles, replacing more polluting models. Members of car sharing programmes also tend to drive fewer miles.

Members of car share programmes may also reduce their reliance on the private car. Experiences in Copenhagen show that people who are part of a car sharing programme both cycle and take trains and buses more⁷⁴. This will create more space for walking and cycling and contribute towards delivery of our vision.

What are the benefits for people in Oxfordshire?

Reducing the number of cars and the miles driven will improve air quality and make local areas more relaxing. Similarly, by reducing the dominance of the private car and reallocating road space to walking and cycling we will further enhance public health and create streets that are welcoming places for people.

Car sharing will also improve accessibility by supporting those who are unable to buy a car or cannot walk and cycle. By combining car sharing with public transport interchanges, such as mobility hubs, there are opportunities to improve connectivity and create a more balanced transport network that supports all users.

Residents in rural areas face specific transport challenges and are more likely to use a car. There are challenges associated with introducing car share facilities in these areas, however the provision of zero-emission car sharing would help to increase transport choices and reduce the impact of private cars.

Policy 70 – Oxfordshire County Council will support the provision of zero emission shared cars and car clubs, in combination with other measures, to reduce the dominance of private motor vehicles and create a more balanced transport network. This will include working proactively to encourage zero emission shared cars and car clubs in rural areas, smaller towns and villages.

Connected and Autonomous Vehicles

There are also more emerging technologies that could significantly change the transport system and contribute to delivery of our vision. The primary technologies we are focusing on as part of this section are Connected and Autonomous Vehicles (CAV) and Unmanned Aerial Vehicles (UAV).

Both of these technologies have the potential to contribute towards our ambitions such as improved road safety, improved air quality and reduced motor vehicle traffic.

Whilst the future of these technologies is uncertain, our overall approach is to support them and seek to shape them in the right way so that they contribute positively to our vision for transport in Oxfordshire.

⁷⁴ https://kk.sites.itera.dk/apps/kk_pub2/pdf/1123_dM2NAXVaGm.pdf

Connected vehicles can be defined as those equipped to exchange information between vehicle and surrounding environment, either through local wireless networks or the internet⁷⁵.

Autonomous vehicles operate in a mode which is not being controlled by an individual⁷⁶. There are several different levels of autonomy as defined by the Society of Automotive Engineers (SAE) up to level 5, full autonomy:



Figure 31 - Levels of driving automation77

Connectivity is not a prerequisite for automation, but its combination with automation can significantly increase efficacy and safety of operation. CAVs can be any type of vehicle, including pods, wheelchairs, motorcycles, cars, buses and lorries.

According to Transport Systems Catapult, the UK market for CAVs could be as much as £42bn by 2035⁷⁸. The same projections see level 4 to 5 autonomous cars making up 40% of total UK car sales by 2035. It is therefore necessary to consider CAVs and how they can be utilised now.

Why is this policy needed?

The UK is anticipated to be the epicenter of CAV innovation and uptake, based on market observations. Oxfordshire is world-leading in the CAV field, with numerous fast-growing companies, such as Oxbotica, Streetdrone, Arrival and most recently Waymo, located in the county, as well as numerous related facilities.

⁷⁵ Lengton et al., 2015

 ⁷⁶ Automated and Electric Vehicles Act 2018
 ⁷⁷ <u>https://www.sae.org/standards/content/j3016_202104/</u>

 ⁷⁸ Transport Systems Catapult, Market Forecast, February 2020

To reach the intermediate and higher levels of autonomy and facilitate connectivity, a few features ideally need to be in place, such as high-definition digital mapping of roads and assets, and connected infrastructure provision. We therefore need to consider CAVs and their requirements.

Benefits can be gathered from CAVs, notably safety benefits as currently around 85% of accidents are caused by human error. But there is also potential for disbenefits to be generated. Clear policy direction is needed to lead adoption and deployment and avoid negative implications whilst maximising the positive impacts.

What are the benefits for people in Oxfordshire?

Supporting CAV uptake has several potential benefits, principally increasing road safety. As discussed previously, improved road safety will help to create attractive environments for residents to walk and cycle in. Connected vehicles can also help optimise the traffic network, leading to increased productivity, reduced congestion and reduced emissions.

Integrating the needs of CAVs into new infrastructure and maintenance programmes will help to avoid the requirement for later, potentially costlier retrofit as automation becomes more commonplace. It may also facilitate access to lower level automation in a wider range of locations.

Supporting automation for shared and freight forms of transport will bring about the greatest benefits to end users, ensuring clean air by avoiding traffic generation, whilst improving access for people, including for those experiencing disabilities.

Policy 71 – Oxfordshire County Council will embed futureproofing for shared and freight CAV deployment scenarios into infrastructure delivery, place shaping design and maintenance programmes and into relevant guidance for development design, through the Innovation Framework.

Unmanned Aerial Vehicles

Unmanned Aerial Vehicles (UAVs) are another transport innovation which requires consideration now and can contribute towards delivery of our vision. UAVs, sometimes referred to as drones, are remote-controlled aircraft or small aerial devices which do not have an on-board pilot.

In the near future, it's anticipated that drones could be used for activities such as traffic and asset monitoring, moving into passenger transfer in the longer term. Drones are already being used in various practical applications, such as cargo delivery, asset inspection and site surveying as part of specific projects.

Why is this policy needed?

UAVs are anticipated to have a potentially greater market share than CAVs in the UK. It is projected that they could account for £42 billion of the UK's GDP by 2030⁷⁹. Their applications are also widespread, meaning potential impact in multiple fields.

⁷⁹ PWC Skies without limits report (2018)

Whilst having potential to bring about benefits, there are also potential down-sides to UAVs, which should be controlled via policy. For example, there are both potential environmental benefits and disbenefits of drones being used for delivery applications, depending on how it is achieved.

What are the benefits for people in Oxfordshire?

Drones could bring about a number of potential benefits, in particular applications such as delivery can reduce the need for freight vehicles, helping to lessen congestion and the associated negative impacts of Heavy Goods Vehicles (HGVs).

For residents, use of delivery drones will bring about benefits such as faster delivery of small items, including medical prescriptions. Cargo delivery by drones is also more cost effective meaning potentially cheaper delivery charges for people.

Their application to monitoring can be beneficially applied to the transport network in a number of possible ways:

- Monitoring assets, allowing defects to be picked up more easily and quickly, meaning less disruption for people
- Monitoring the network, to support better network management
- Monitoring construction or maintenance works, to check on compliance

Policy 72 – Oxfordshire County Council will embed futureproofing for drone usage into infrastructure delivery and maintenance programmes and into relevant guidance for development design through the Innovation Framework.

Policy 73 – Oxfordshire County Council will seek to ensure oversight of drone use in the county, including via reviewing data requirements to facilitate future integration of UAV oversight with traffic management control systems.

Policy 74 – Oxfordshire County Council will review data with a view to opening up data, such as mapping data, which will facilitate beneficial use of drones.

Living Lab

Development of the innovations in this chapter will be primarily taken forward by the county councils Innovation Hub (iHUB). The iHUB was created in 2015, initially focussed on transport innovation. It has since broadened out into a wide range of other areas including energy, modelling, air quality and infrastructure.

iHUB explainer

The iHUB has been working collaboratively with world leading organisations to trial new ideas and models, practically enabling Oxfordshire to become a world leader in public space innovation.

iHUB has been instrumental in developing links to business and academia, as well as securing external funding for projects. In 2018 and 2019, the team secured more than £6m of income to the council, and more than £100m to the region.

It has helped the growth of companies like Oxbotica, Latent Logic, Zipabout and Arrival. The innovation HUB at Oxfordshire County Council has been one of the most successful innovation teams in local government.

We are seeking to capitalise on iHUB's experiences and ensure Oxfordshire remains at the forefront of transport innovation. One way in which this can be achieved is by supporting Oxfordshire's Living Lab approach.

A living lab is an open innovation ecosystem, which is user-centred, and operates within a given geographical location. It integrates different types of organisation together to facilitate research and innovation processes in real-world settings. The aim of a living lab is to support the accelerated design, prototyping, evaluation and testing of technologies in a real world environment.

Oxfordshire has already adopted a living lab approach, hosting many projects and tests of innovative technologies and approaches. For example, multiple different CAV deployments have been or are being tested in partnership with stakeholders.

A community interest company called Living Oxford⁸⁰ has been set up for the county, aiming to co-create a formalised framework and processes for living lab projects so that learning can be shared and built upon by future projects.

Why is this policy needed?

Oxfordshire's Local Industrial Strategy 2019 (LIS) put forward the development of Oxfordshire as a living lab to help solve the UK's Grand Challenges, with the explicit ambition for Oxfordshire to become one of the top 3 innovation ecosystems in the world by 2040. The LTCP aims to support this ambition.

Furthermore, there are opportunities to capitalise upon Oxfordshire's significant research, development and innovation assets. Working in partnership with stakeholders such as the University of Oxford and Oxford Brookes, there are opportunities to trial technologies which will contribute to delivery of our vision and future proof Oxfordshire's transport infrastructure.

What are the benefits for people in Oxfordshire?

As a co-creative approach, the living lab model gives people the opportunity to collaborate in developing future mobility solutions. This means that the solution providers can ensure that they are meeting the real needs of people in Oxfordshire. It also means that the needs of different kinds of people with different needs can be better considered, such as those with disabilities.

The living lab approach also has the benefit of attracting more investors and businesses working in research and development into the region, creating jobs which will benefit the local economy and Oxfordshire residents.

Policy 75 – Oxfordshire County Council will continue to support a living lab approach to transport innovation, delivering projects and supporting tests of innovative solutions, in partnership with other organisations and the public, ensuring an open, transparent and inclusive approach.

⁸⁰ <u>http://www.livingoxford.org/</u>

Innovation Framework

In order to consider all of these changes, Oxfordshire County Council has been developing an Innovation Framework. The framework is intended to guide both the integration of innovations within development and infrastructure, and to provide a consistent approach to futureproofing for the mainstreaming of current innovations, such as CAV, UAV and 5G.

The framework, which is a supporting document of this LTCP, sets out a series of principles which should be applied to the integration of innovation into new development and infrastructure, so that innovation is used to further policies and strategies such as those within this LTCP.

It also sets out a trajectory of anticipated uptake of different innovations over the coming years and provides some guidance on how these can be futureproofed for. In addition, case studies and information evidencing viability of planning for and integrating innovation into development are also provided.

Why is this policy needed?

The Innovation Framework will ensure solutions are considered during planning and construction, so that developments and transport infrastructure are futureproofed.

As well as serving a purpose, the innovation also needs to be fit for that purpose; the framework therefore looks to guide the kinds of innovation which should be considered and in what contexts. This will help to ensure the transport innovations in the LTCP are considered and delivered in a way that helps to deliver our vision.

What are the benefits for people in Oxfordshire?

Futureproofing will help to avoid the kind of situation which has occurred in the past, where the connectivity infrastructure put in place in new developments is no longer fit for purpose by the time it is occupied.

By supporting the use of innovation to further strategic aims and goals, the framework can help facilitate many of the benefits described in the LTCP. Ultimately, the Innovation Framework seeks to ensure developments and infrastructure are fit for the future, meeting the needs of users.

Policy 76 – Oxfordshire County Council will work with our District and City councils to integrate the Innovation Framework into the planning process. This will ensure relevant futureproofing is undertaken and appropriate innovations are integrated into infrastructure development where feasible, practical and beneficial to do so.

Data

Transport data is closely related to many of the innovations in the previous chapter and also has close links to several other policies such as digital infrastructure. As with innovation, transport data in isolation will not solve many of our issues. However, it has the potential to support many of the policies outlined elsewhere and contribute to delivery of our vision.

The transport sector has always collected and analysed data. However, new ways of collecting and analysing large quantities of data are presenting opportunities to provide a smarter and more efficient transport network.

There has been a shift towards providing open data. The provision of open data allows transport data to be more widely available. It can therefore be used for innovations in the private sector and combined with data from other sectors to improve our understanding of transport user needs.

<u>Open data</u>

Open data is data that is available to everyone to access, share and use⁸¹. Open data should be easy to use and in a standardised format.

Open data is a government priority and is seen as a key enabler for the government's digital transport strategy. Transport Systems Catapult estimated that not sharing, and not making transport data open, could result in £15bn in lost direct and indirect benefits to the UK between 2017 and 2025⁸².

The use of data analytics has also driven the growth of user-focused services. People increasingly expect the transport sector to match other sectors in terms of convenience and personalisation. The increased levels of data available will help us to achieve this by better understanding travel patterns.

Data

Data has also become available from a range of different sources and at larger quantities. New data sources include edge devices (devices that provide data between a local network and a wide network, such as routers), Internet of Things and 5G.

We need to ensure that data is reliable, consistent, comprehensive, secure and upto-date to bring the best benefits. We also need to follow changes to ensure our approach is best supporting the opportunities presented by transport data.

Why is this policy needed?

We are seeking to improve our approach to data because it can be leveraged to ensure we're meeting residents' needs, measure progress, understand future needs and improve our awareness of changes.

⁸¹ <u>https://theodi.org/</u>

⁸² The case for government involvement to incentivise data sharing in the UK Intelligent Mobility sector — Transport Systems Catapult 2017

We can leverage the benefits of data by using it in a range of council functions. These include modelling, network management, monitoring, infrastructure planning and policy making.

Data will also play a role in helping to facilitate the establishment of a highly connected, intelligent transport system. In order to leverage data in this way we need to consider cybersecurity and set out a consistent approach about data usage to ensure there is a reliable single point of truth.

What are the benefits for people in Oxfordshire?

Data will help to improve our understanding of travel patterns and enable us to provide a safer, cleaner and more personalised transport network. In this way it will help to encourage alternatives to the private car and create a more efficient transport network for all users.

Collecting more granular data will support us in assessing the needs of different kinds of citizens. This will help to reduce inequalities by understanding and catering for the different accessibility needs of people and businesses.

As outlined previously, better real time data will improve our network management. This can allow near real time adaption to changes on transport networks, helping to minimise disruptions to journeys. It can also help us to prioritise walking, cycling and public transport making these journeys easier for residents.

Policy 77 – Oxfordshire Council will implement a consistent approach to gathering, using and sharing data, in accordance with Innovation Framework guidance, which will be applied across monitoring, management and modelling.

Modelling

One application of transport data is through transport modelling. Transport modelling refers to the use of data in order to forecast anticipated future transport movements. Traditionally, modelling has been undertaken on a number of different levels, from strategic models through to more detailed microsimulation models.

We have been working in partnership with a number of organisations to create a new kind of model. The Oxfordshire Mobility Model (OMM) combines features of different types of models to provide the geographical spread of a strategic model, with the level of detail provided by microsimulation models.

This combination of features means that the model can be more widely applied to a variety of different needs, providing consistent information for decision making. Modelling will be used when developing and assessing schemes related to the LTCP. The OMM will ensure we have the best data available and a consistent approach. The limitations of modelling in predicting wider behavioural changes will be factored in where schemes seek to provide for active travel and public transport.

Why is this policy needed?

Models are primarily used to assess likely impacts of developments, schemes and projects and help to choose more favourable options. By developing the OMM we will have a model which incorporates better data and will provide improved information for decision making on these matters.

The OMM will also enable us to calibrate the baseline data against comprehensive monitoring data. This will improve the data which underpins our model and modelling outputs. It is important that we establish this feedback loop in order to:

- Create consistency in modelling outputs
- Improve decision-making
- Incorporate all current models and data
- Provide a single point of truth for planners, developers and other council teams

What are the benefits for people in Oxfordshire?

The primary benefit of developing and applying the OMM will be improved decision making which will in turn deliver better outcomes in support of our vision.

Another benefit to promoting use of the OMM is that there will be a consistent approach to modelling so that all developments and schemes are being assessed using the same data.

Policy 78 – Oxfordshire County Council will promote the use of OMM for both developers and planners as the first option.

Policy 79 – We will continue to develop OMM including:

- The integration of monitoring tools when ready
- Expanding the OMM capabilities and use cases as needed rather than create new isolated models

Policy 80 – Oxfordshire County Council will use modelling to support a 'decide and provide' approach rather than 'predict and provide' to support our transport vision.

Monitoring

It is important to consider how we monitor the LTCP and other transport interventions in the county. Monitoring interventions improves our understanding of their impacts. This data can be used to make improvements and inform the development of future solutions.

There are currently a number of issues associated with monitoring and evaluation. These include inconsistent monitoring, monitoring when it is too late, lack of methodological approach and challenges associated with data collection.

We are therefore seeking to improve the transport monitoring and evaluation process. We plan to achieve this through four primary actions:

- Establishing a systematic monitoring and evaluation methodology
- Conducting a data mapping and linking exercise within the county council
- Develop long term data strategies for all key policies
- Development of a monitoring tool

Why is this policy needed?

Improving monitoring and evaluation will enable us to collect data to inform future solutions. We also want to improve monitoring and evaluation to enhance our transparency and accountability.

We are committed to delivering the LTCP and our transport vision for Oxfordshire. In order to achieve these aspirations, it is important that progress is monitored, and we are held to account in areas that are not on track.

Development of a monitoring tool will be a key aspect of improving our approach to monitoring and evaluation. We are developing this tool in order to combine data inputs into one place and create a single point of truth. The tool will also integrate Key Performance Indicators allowing comparison of real life against targets.

What are the benefits for people in Oxfordshire?

Improving monitoring and evaluation will help us to improve how we design future schemes. This will support us in providing better transport infrastructure for Oxfordshire residents.

Improved monitoring and evaluation will help us to see what transport schemes support alternatives to the private car. This will improve delivery of our vision and deliver the benefits associated with reduced private car use.

Policy 81 – Oxfordshire County Council will work towards creating a monitoring and evaluation methodology and tools which combine datasets and can be consistently applied to monitoring development, schemes and infrastructure.

Policy 82 – Monitoring and evaluation tools will be used to support future policy formation and other relevant guidance to ensure learning is disseminated and acted on in future schemes and developments.

Policy 83 – The impact of transport schemes and development on specific groups will be identified to promote equitable intervention.

Policy 84 – Existing Oxfordshire County Council data sources will be mapped and linked to make the best use of previous investment. Further investment will be investigated to ensure ongoing data-based monitoring for key policies.

Freight and logistics

The movement of goods is essential to supporting many aspects of our lives at both the local and national level. However, there a number of complex challenges surrounding the freight system, particularly at the local level.

The movement of goods in Heavy Goods Vehicles (HGVs) and Light Goods Vehicles (LGVs) contributes to emissions, congestion and impacts on our environment. It is therefore necessary to ensure that goods are moved in a zero-carbon, efficient and safe manner if we are to achieve our vision.

This will involve encouraging cleaner vehicles as well as shifting the way in which goods are currently moved. By encouraging alternative modes of transport there is an opportunity to reduce the number of HGVs and LGVs on the county's roads.

Reducing the number of HGVs and LGVs will contribute to addressing congestion in urban areas. This will enable us to make better use of road space and create attractive places for people to walk and cycle in. It will also help reduce conflicts with vulnerable road users and improve road safety.

We believe that there are two key strands which can contribute to this in Oxfordshire: freight consolidation and cycle freight.

We have included high level policies focused on these key areas in this chapter. More detailed information can be found in the LTCP Freight and Logistics Strategy which has been published alongside the LTCP.

Freight and Logistics Strategy

A dedicated freight and logistics strategy is required to address the complex challenges associated with moving goods in Oxfordshire. In order to guide the strategy, we have identified a set of key principles which it will be structured around.

The supporting freight and logistics strategy includes more detail about the proposed policies and actions required to support delivery of our key principles.

What are the benefits for people in Oxfordshire?

Developing a delivering a freight and logistics strategy around our key principles will deliver a range of benefits to people in Oxfordshire. For example, ensuring that goods are moved using appropriate routes will help to improve health and wellbeing by reducing noise pollution, air pollution and vibration.

Efficient movement of goods through Oxfordshire will help to support the national economy and local economy. Measures to improve efficiency will likely help to tackle congestion, benefitting residents and operators by keeping costs down and helping to meet customer expectations.

Supporting low emission vehicles and measures to reduce local air pollutants from freight will contribute to delivery of a zero-carbon transport network and will help to improve health in Oxfordshire.

Policy 85 – Oxfordshire County Council will develop and deliver a freight and logistics strategy based around the principles of:

- Appropriate movement
- Efficient movement
- Zero-tailpipe emission, zero-carbon movement
- Reducing local air pollutants
- Safe movement
- Monitoring movement
- Partnership working

Freight consolidation

Freight consolidation is an important part of logistics. It allows for more efficient vehicle usage and can reduce both the number of vehicles and distance travelled.

Freight consolidation centres are operations that receive multiple small deliveries and convert them into fewer deliveries to the destination. This is often done in zeroemission vehicles or by cargo bike.

Freight consolidation centres can vary in scale and there are different operating models. Many consolidation centres are used by one company to improve the efficiency of their operation. However, other models exist where centres are used by multiple operators. The most common examples are urban consolidation centres, micro-consolidation centres and construction consolidation centres.

It is recognised that there are few examples of self-sustaining urban consolidation centres. However, many of those in operation have shown evidence of benefits. For example, the 'Distropolis' micro-consolidation centres in Paris have reduced the number of vehicles by 20%⁸³. In light of this, we will continue to review and explore the potential for freight consolidation with partners.

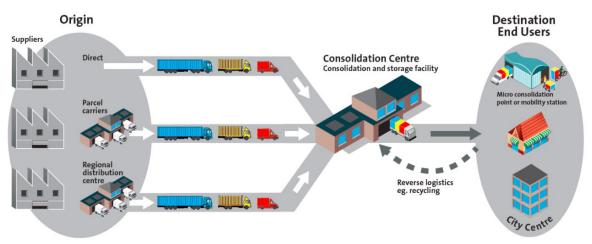


Figure 32 – Summary diagram of freight consolidation⁸⁴

⁸³ PBA and WYG (2018) Draft London Freight Consolidation Feasibility Study

⁸⁴ Travel West: Bristol Freight Consolidation Centre Case Study

Case Study – Bristol Freight Consolidation Centre

The Bristol Freight Consolidation Centre was initially set up as a pilot scheme in 2004 with European funding to help alleviate issues associated with freight in Broadmead, Bristol. Following the successful pilot, the operation grew, and the service extended to retailers in other parts of the central Bristol area

At its peak, a 70% to 80% reduction in the number of onward trips was seen by the freight consolidation scheme. This meant that for every 10 vehicles that made a delivery to the consolidation centre, just 2 or 3 onward journeys to central Bristol were made. This led to a reduction of 11,034 kg of CO₂ and 358 kg of NOx⁸⁵.

Why is this policy needed?

Freight consolidation has the potential to help reduce carbon emissions and contribute to delivery of our vision. Consolidation centres can reduce the number of vehicles in an area and make use of zero emission vehicles of smaller classes which are readily available for 'last mile' delivery. This policy promotes freight consolidation and will ensure consideration of its requirements to deliver the associated benefits.

There is an opportunity to link freight consolidation centres and new developments so that they are built in and these benefits are delivered from the outset, this policy will help to ensure these opportunities are realised.

It may also be possible to establish rural consolidation centres to reduce the number of vehicles directly accessing rural towns and villages. This will deliver air quality improvements, as well as helping to protect the rural environment of Oxfordshire.

What are the benefits for people in Oxfordshire?

As outlined above, freight consolidation can help to reduce the number of vehicles. This will create more relaxing neighbourhoods and improve health by reducing air and noise pollution.

Reduced numbers of delivery vehicles will help us to create safe, attractive environments where a wide range of people choose to walk and cycle. Freight consolidation will also deliver benefits to freight operators by improving efficiency. This will reduce costs, supporting the local economy, businesses and jobs.

Policy 86 – Oxfordshire County Council will work with partners to improve the efficiency of goods movement and minimise its impacts by reviewing and exploring the potential for freight consolidation centres.

Policy 87 – Oxfordshire County Council will place a priority focus on enabling zeroemission last mile delivery when working with partners to design freight consolidation centres.

⁸⁵ Travel West: Bristol Freight Consolidation Centre Case Study

Cycle freight

Cycle freight refers to the transportation and delivery of goods using bicycles or electric bicycles. There is an existing cycle freight service which operates successfully in Oxford called Pedal and Post. We believe there is potential to expand the use of cycle freight within in Oxford, particularly with introduction of the Zero Emission Zone, and in other towns.

Case Study – Pedal and Post

Pedal and Post is a sustainable courier and storage firm operating in Oxford. Pedal and Post uses cargo bikes to deliver medical supplies and samples, e-commerce parcels and other items.

Pedal and Post have various partnerships including with Baxter Healthcare and OUH Trust. As part of this partnership, more than 25,000 products were delivered between August 2020 and February 2021. This service has halved the time it takes for products to travel from Baxter's compounding facility in Cowley to the hospital site⁸⁶.

As of August 2021, Oxfordshire County Council are working to purchase e-cargo bikes for Pedal and Post, which will include a set of lease bikes for Oxford businesses to lease at low cost to try out before they buy.



Figure 33 – Cycle freight operated by Pedal and Post in Oxford⁸⁷

http://www.pedalandpost.co.uk/pedal-post-pedal-power-drives-improved-medical-service-and-greener-deliveries/
 http://www.pedalandpost.co.uk/

Why is this policy needed?

In order to deliver a zero-carbon transport system, support clean growth and protect the county's natural and historic environment it is necessary to shift the way goods are currently moved. Cycle freight is a viable alternative for replacing short LGV and HGV trips and will therefore contribute to achieving these aspirations.

It is also important that we support the freight industry and local businesses by ensuring efficient and reliable journey times. Cycle freight can bypass traffic offering reliable journey times. Bicycles also have lower running costs than vans or HGVs, offering local businesses a cheaper option for delivery.

What are the benefits for people in Oxfordshire?

Cycle freight will help to reduce the number of motorised vehicles. This will improve health and wellbeing by reducing emissions from HGVs and LGVs. It will also help to reduce congestion and noise pollution.

Encouraging the use of cycle freight will help to reduce the dominance of motor vehicles and create safe, attractive environments where residents choose to walk and cycle. This will help to deliver our vision and the benefits of physical activity outlined previously.

Cycle freight could also deliver benefits to local businesses through improved journey time reliability and reduced costs, helping to support the local economy and jobs.

Policy 88 – Oxfordshire County Council will promote cycle freight to support a shift from motorised transport to bicycles. In order to achieve this, we will work with partners to share knowledge and investigate opportunities related to cycle freight.

Regional connectivity and cross-boundary working

Having outlined our policies for discouraging unnecessary individual private vehicle use and encouraging walking, cycling, public and shared transport, the final two chapters consider the principles for how we will deliver these measures.

The first of these, is considering regional connectivity and working with the crossboundary partners outlined in the Oxfordshire context chapter. It is important that we consider how we work with these partners to deliver improvements that support our vision.

This chapter is also important because transport is not confined by county boundaries and we recognise that residents travel to surrounding counties for work and leisure. Working with partners will help to improve travel choices and journey experiences for these residents.

What do we mean by regional strategy and cross-boundary working?

Regional strategy considers similar themes to local policies and strategies but gives greater focus to where solutions to transport issues can benefit from shared approaches or best practice, for example first/ last mile connectivity.

Strategies that are linked to typically longer travel flows, can also be more suited to being considered at a regional scale. Such strategies can include freight, rail and longer-distance coach/ bus travel.

Cross boundary working refers to the relationships developed between neighbouring local highway and unitary authorities to achieve joint ambitions and collaborate, in the context of our duty to cooperate obligations. Cross boundary working can also involve infrastructure providers such as National Highways and Network Rail whose transport networks invariably cross many administrative boundaries.

Why does Oxfordshire County Council champion partnership working?

Oxfordshire County Council recognises the value and benefits of cultivating good working relationships with surrounding local authorities, regional/ sub-national and statutory bodies. These benefits include:

- More efficient and effective use of resources.
- A single voice to funding bodies creating a unified and stronger message.
- Local and regional issues can be understood together, ensuring greater compatibility in the development of policies and projects.

What is Oxfordshire County Council's approach to working with others on infrastructure planning?

Oxfordshire County Council has a role in both collaborating with key partners locally, regionally and nationally, but also influencing the approach to relevant workstreams and projects that have an impact on Oxfordshire.

At an Oxfordshire level, we actively seek to collaborate with the Oxfordshire District and City Councils both individually and collectively on strategic matters as part of the Oxfordshire Growth Board. At a regional level, we are also involved in collaborating on joint studies with EEH.

As government-led OxCam Arc proposals grow in momentum, we also welcome the opportunity to collaborate on cross-cutting policies across the pillars of infrastructure, including transport, environment, economy and strategic planning. We will seek to influence those policies that have direct relevance to Oxfordshire on the basis of our agreed LTCP policy commitments and our other existing or emerging strategies.

When working with neighbouring authorities, sub-national transport bodies and statutory bodies, there will be a particular focus on the LTCP vision and our objectives to reduce private car use and delivery a zero-carbon transport system.

Policy 89 – Oxfordshire County Council commit to working collaboratively with subnational transport bodies and will seek to influence regional work being led by Network Rail and National Highways on the development of the rail, road, public transport and active travel networks. Our collaboration will be guided by relevant policies included in the LTCP. Of particular importance will be working collaboratively on the de-carbonisation of the transport network.

Policy 90 – We will continue to work with neighbouring authorities to improve walking, cycling and public transport connectivity in cross-boundary locations to support the needs of those local communities affected. We will also continue to work with Oxfordshire local planning authorities, the Oxfordshire Local Enterprise Partnership and the Future Oxfordshire Partnership on these cross-boundary issues.

Local connectivity

Local connectivity is a key aspect of many everyday lives. The ease of journeys, choices available and experience of travelling all affect health, wellbeing and equality in the county.

The policies outlined in the LTCP have been identified to help to address these issues and improve local connectivity, whilst creating a healthier and more attractive Oxfordshire.

However, in addition to the high level policies outlined in the LTCP, we recognise that there is a need to create more detailed plans for specific towns, road corridors and areas. These strategies will be the main way in which the LTCP policies are developed into specific scheme proposals.

Area transport strategies

A set of area and route strategies were published in support of LTP4. This included strategies for the A40, A420, Banbury, Bicester, Carterton, Science Vale (Wantage, Grove, Didcot, Harwell, Milton, Culham), Witney and Oxford.

We have reviewed these strategies and the progress made on delivering them as a first step in our process to update them. We have summarised the progress made on delivering these strategies since their adoption in Appendix 5.

Our review of the LTP4 area and corridor strategies has identified the need for them be redeveloped. The primary reasons for this are to consider changes since LTP4 such as changes to population and the changing priorities outlined in the LTCP. Our proposed approach to development of the LTCP area and corridor strategies is outlined in the following policies.

Why is this policy needed?

The LTCP area strategies will outline how the LTCP vision and outcomes are delivered in locations across the county. They will create more detailed plans that can be used to guide future scheme development, funding bids, responses to planning applications, developer contributions and will support and enable sustainable growth.

We anticipate that the policies in the LTCP will form a 'toolkit' for the area transport strategies. The area transport strategies will reflect the LTCP priorities and provide an indication of how LTCP policies might be applied in different geographic areas. Where developed, LCWIPs will be incorporated into area strategies to identify walking and cycling schemes.

We are seeking to increase the geographic coverage of the area strategies through a blending of geographic scopes. This will be achieved through a tiered approach, with some strategies covering broader areas in less detail.

The LTCP area strategies will be produced as a 'part 2' in 2022. This will allow more time to develop the detail and will allow for the area strategies to better fit with:

• Oxfordshire Plan 2050

- Arc Spatial Framework development
- Local Plan development
- EEH Regional Connectivity Studies

The proposed LTCP area strategies are shown below:

District	Town / area		
Cherwell	Cherwell (smaller settlements for example Deddington, Kirtlington, Upper Heyford)		
Cherwein	Bicester		
	Banbury		
	West Oxfordshire (smaller settlements for example		
	Burford, Woodstock)		
West	Carterton		
Oxfordshire	Eynsham		
	Witney		
Chipping Norton			
	Vale of White Horse (smaller settlements for example		
Vale of White	Shrivenham, Kingston Bagpuize)		
Horse	Abingdon		
	Faringdon		
	South Oxfordshire (smaller settlements for example		
	Watlington, Chinnor, Chalgrove)		
South	Henley on Thames		
Oxfordshire	Wallingford		
	Thame		
	Science Vale (Wantage, Grove, Didcot, Harwell, Milton,		
	Culham)		
Oxford	Central Oxfordshire (Oxford, Horspath, Wheatley,		
Chiola	Kidlington and surrounding villages, 'unmet needs sites')		

Figure 34 – Area transport strategies for development

What are the benefits for people in Oxfordshire?

Producing updated area transport strategies will outline how the LTCP policies are delivered across the county. The area transport strategies will put our transport user hierarchy into practice and deliver schemes that consider human health first. This will improve walking, cycling public and shared transport infrastructure and help us to create healthy communities across Oxfordshire.

Policy 91 – Oxfordshire County Council will produce area transport strategies that align with the LTCP vision and translate the LTCP policies into schemes for use in bidding, funding and developer negotiations. Strategies will be developed for the areas outlined on figure 34.

Transport corridor strategies

In terms of road links, the county relies heavily on the A34 for internal trips which carries up to 70,000 vehicles per day. However, there are several other key road links for local connectivity including the A40, A420, A41 and A44.

Identifying improvements to these corridors that align with the LTCP, will address inter-urban journeys and link the area transport strategies together as part of an integrated countywide transport network.

Why is this policy needed?

As with the area transport strategies, there is a need to develop more detailed strategies for key transport corridors to outline how the LTCP will be delivered in practice.

We recognise that journeys in Oxfordshire are mixed, with movement both within and between towns. It is therefore necessary to consider how we can improve journeys on key corridors between towns.

Previously, approaches to key transport corridors have largely been focused on the motorised vehicles. Therefore, we need to consider how our approach needs to change in the context of the LTCP to promote walking, cycling, public and shared transport, whilst acknowledging the rural nature of the county.

What are the benefits for people in Oxfordshire?

Producing updated transport corridor strategies will help to deliver the LTCP in practice and deliver many of the benefits described elsewhere in this document. This includes improving facilities for walking and cycling and increasing the attractiveness of public transport on key corridors to improve health, wellbeing, journey time reliability and reduce transport's impact on the environment.

Policy 92 – Oxfordshire County Council will produce transport corridor strategies that align with the LTCP vision and translate the LTCP policies into schemes for use in bidding, funding and developer contributions. Strategies will be developed for:

- a. A40
- b. A420
- c. A41
- d. A44
- e. M40/A34

Rural journeys

The LTCP and the policies in it apply to all of Oxfordshire. However, it is recognised that residents in rural communities face specific connectivity challenges that will require a targeted approach.

Oxfordshire is the most rural county in the south east with 2.6 people per hectare compared with the regions average of 4.8 people per hectare. 40% of the population live in smaller towns and villages⁸⁸ and so there is a need to consider how we

⁸⁸https://www.ons.gov.uk/peoplepopulationandcommunity/populationandmigration/populationestimates/bulletins/annualmidyearpopulationestimate <u>s/mid2017</u>

improve connectivity for these residents, in the context of the LTCP. Specific challenges that residents in rural areas have include:

- Poorer provision of and access to digital connectivity.
- Reduction and removal of public transport services.
- Fewer dedicated walking and cycling routes.
- Fewer local facilities and services, increasing the need to travel.
- Roads that are less intensively managed than urban and main roads.
- Public rights of way that could be better connected and managed.
- Older average population with different mobility needs.

Existing transport patterns show that in rural villages, the car and van are used significantly more than other modes of transport. In 2016 to 2017 they accounted for 76% of trips, compared to 53% in urban locations⁸⁹. Tailored solutions to account for this are required.

Furthermore, the Office for National Statistics projects that from 2016 to 2041 over 80% of population growth will be within the over-65 age group, with those in the over-85 age category almost doubling in the same period.

When we consider that almost 50% of over 80s are unable to travel easily to their nearest supermarket⁹⁰ and that much growth will be in rural areas and peri-urban areas by necessity, this issue is likely to worsen. This further highlights the need for specific consideration of rural journeys.

Why is this policy needed?

Our vision seeks to make walking, cycling, public and shared transport the natural first choice for journeys. All of these modes face specific challenges in rural areas as outlined above. However, we believe that many of the policies in the LTCP can be tailored to rural areas. We have outlined below which LTCP policies will be central to addressing the challenges facing rural residents.

Poorer provision of and access to digital connectivity

• Digital infrastructure and 5G policies – These policies seek to expand digital connectivity across the county and will enable rural residents to work, shop and access services such as GP appointments from home.

Reduction and removal of public transport services

- Bus strategy The principles outlined in the bus strategy policy will apply across the county. The policy will be supported by our Bus Service Improvement Plan, bus strategy and area transport strategies which will consider rural bus journeys in more detail.
- Community transport Working with local communities to develop community transport solutions will help to tackle isolation, improve connectivity and provide a transport option in rural areas without a traditional bus service.
- *Mobility hubs* We are supportive of and will explore the development of rural mobility hubs to improve connectivity.

⁸⁹ Government Office for Sciences, A time of unprecedented change in the transport system, January 2019

⁹⁰ Holley-Moore and Creighton, 2015

Fewer dedicated walking and cycling routes

- Strategic Active Travel Network The SATN will identify inter-town routes and provide us with a strategic approach to planning walking and cycling interventions in rural areas.
- Greenways Many Public Rights of Way (PRoW) in Oxfordshire are in our rural areas. Developing these into high quality multi-user routes will help to improve walking and cycling routes in rural areas.

Fewer local facilities and services, increasing the need to travel

- 20-minute neighbourhoods The 20-minute neighbourhood approach can be tailored to rural areas. This includes:
 - Developing our market towns as 20-minute neighbourhoods.
 - Improving walking and cycling connectivity between small villages so that a range of services are accessible locally. Measures such as the SATN, Greenways and Slow Ways can help to achieve this.
- *Digital infrastructure and 5G policies* Will support people to access services from home, as outlined previously.
- Zero Emission Vehicles As part of work to develop a long term ZEV infrastructure strategy we will consider ways to support rural residents so that when travel is required it can be done so in a zero-carbon way.

Roads that are less intensively managed than urban and main roads

• Asset management – With adoption of the LTCP there is an opportunity to review our approach to asset management, in accordance with our transport user hierarchy.

Public rights of way that could be better connected and managed

• Strategic Active Travel Network and Greenways – As highlighted previously, these policies will help us to plan for and better connect public rights of way in rural areas.

Older average population with different mobility needs

- Healthy Streets Approach and Health Impact Assessment These are applicable in both rural and urban areas. Embedding them into our guidance and decision making will ensure future work in rural areas considers different mobility needs and health inequalities.
- Connected and Autonomous Vehicles (CAV) Supporting the deployment of CAV's will help to improve the future accessibility of older people in rural areas.

We will also continue to explore new approaches and technology which can play a role in improving rural transport connectivity. This could include rural car clubs and demand responsive transport services.

It is recognised that cars will continue to be a part of the transport system in Oxfordshire. However, we want to accelerate the rate at which existing cars are replaced with zero emission vehicles to improve air quality. In order to achieve this in rural areas we will need to consider the approach to BEV charging provision.

What are the benefits for people in Oxfordshire?

By delivering tailored solutions in rural areas we can encourage and increase the use of walking, cycling, public and shared transport modes. This will ensure we are delivering the vision across the county and that everyone is receiving the health benefits of physical activity and clean air.

It will also help to improve connectivity in rural areas, providing more choice for everyday journeys, as well as tackling isolation and inequalities.

Policy 93 –Oxfordshire County Council will work with partners and stakeholders to develop tailored solutions for our smaller market towns and rural areas that improve connectivity, accessibility, and contribute to delivery of our transport vision.

Funding and implementation

The LTCP outlines a clear vision to deliver a zero-carbon Oxfordshire transport system that enables the county to thrive whilst protecting the environment and making Oxfordshire a better place to live for all residents.

As outlined throughout the document, we plan to achieve this by reducing the need to travel, discouraging unnecessary individual private vehicle and making walking, cycling, public and shared transport the natural first choice. The policies included in the LTCP are the tools that we believe are necessary to achieve this.

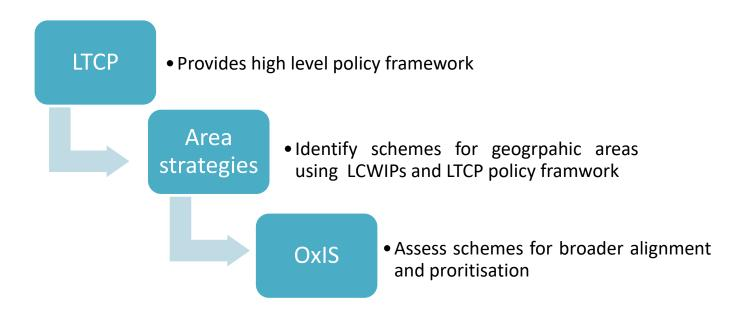
This chapter of the LTCP builds on the local connectivity chapter to outline how we will deliver the policies and overall vision. This includes identifying potential funding sources and timescales.

Policy to scheme process

The LTCP provides the high level policy framework to guide future work on transport in the county. Many of these policies will ultimately be delivered as transport schemes.

The area transport strategies will reflect the LTCP priorities and provide an indication of how LTCP policies might be applied in different geographic areas. This will create more detailed plans and identify specific schemes.

Schemes from the area strategies will then be assessed via the Oxfordshire Infrastructure Strategy framework. This will ensure proposals are meeting broader council policy and help with prioritisation. They will then progress through the development pipeline as suitable funding arises and be included in relevant strategies such as local plans and their associated infrastructure delivery plans.



Implementation

The LTCP will be delivered in a number of ways. This includes physical infrastructure improvements and the creation of new infrastructure. However, the LTCP will also be delivered through the planning process and other means. An overview of all delivery processes is outlined in this section.

Delivery of physical infrastructure and services

In order to deliver some policies in the LTCP there will need to be new and improved services and infrastructure. These improvements will be funded in a range of ways. Further detail about funding is provided later in this chapter.

Influencing development

Working closely with the district councils there is an opportunity to shape the Oxfordshire Plan 2050. The Oxfordshire Plan 2050 will contain policies about where housing is allowed and how developments are built. Embedding LTCP policies such as 20-minute neighbourhoods, will help to shape these developments from the outset and contribute to delivery of the vision.

The county council also responds to planning applications and negotiates with developers regarding contributions. The transport user hierarchy policy will guide how the county council addresses these situations. In this way, walking and cycling will be prioritised, and new developments will contribute to delivery of the LTCP.

Council decision making processes

The LTCP will also be implemented by changes to the county council's guidance and decision making processes. Application of the transport user hierarchy and Healthy Streets approach will guide how the county council approach transport. This shift will prioritise walking and cycling and ensure that all decision making is contributing to delivery of the LTCP.

As outlined in policy 11, we will make Health Impact Assessments a requirement for future schemes. This will further help to deliver the LTCP policies by ensuring consideration of human health.

Funding

Many of the policies identified in the LTCP will require funding to deliver. However, councils no longer receive funding directly to spend on transport improvements. We will therefore work hard to identify alternative funding sources to enable delivery of the LTCP. Key potential funding sources are outlined below.

Funding bids

From time to time, there are opportunities to submit bids to specific grant funding opportunities. These funding opportunities come from a range of sources including central government and the DfT.

With tightening local authority budgets, these opportunities are particularly valuable, allowing us to carry out work no longer affordable from Council budgets. We will seek to bid for every suitable opportunity.

Case Study - Active Travel Fund

The Department for Transport's Active Travel Fund supports plans to reallocate road space to cyclists and pedestrians and create an environment that is safer for walking and cycling.

The fund has so far been allocated in 2 phases. Oxfordshire County Council submitted and successfully received, over £3 million in funding from our phase 1 and 2 submissions. This has led to the delivery of a range of walking and cycling schemes across the county. Further details can be found on the Active Travel Fund page on our <u>website</u>.

In August 2021, we submitted a bold funding bid containing over £21 million of schemes to the third round of the Active Travel Grant. We expect to hear the outcome of the bid in Winter 2021.

Developer contributions

Developers either contribute towards improvements to mitigate their transport impacts either through direct legal agreements or carry out works themselves under S278 Agreements with the Council.

In some situations, a Community Infrastructure Levy is also payable to the district or city council, and the County Council may be able to agree with the relevant authority to use some of those funds for transport schemes.

Through this it is possible for developers to deliver infrastructure, provide for new or extended bus services or contribute towards larger schemes. We will continue to work with developers to secure contributions which help to deliver the LTCP.

Partnership working

Funding or delivery opportunities may also be available to our partners such as the Local Enterprise Partnership (LEP), district and city councils. We will continue to work with these partners to take account of the various funding sources available.

There may also be funding opportunities available through neighbouring local authorities. We will seek to work strategically with other local authorities, where applicable, to secure and develop further funding opportunities.

Demand management

We are proposing several demand management measures including the workplace parking levy and zero emission zone. Further CAZs or ZEZs will also be considered. These measures will provide a funding stream which could be used to deliver other transport schemes outlined in the LTCP.

Implementation plan

We have developed high level implementation plans to show indicative timescales for delivery of the LTCP policies. This helps to highlight the phasing of interventions and that some policies will take more time to develop and implement than others. A summary of timings is shown below, the full implementation plans for each policy focus area can be found in Appendix 4. More detailed implementation plans will be developed as part of the area transport strategies.

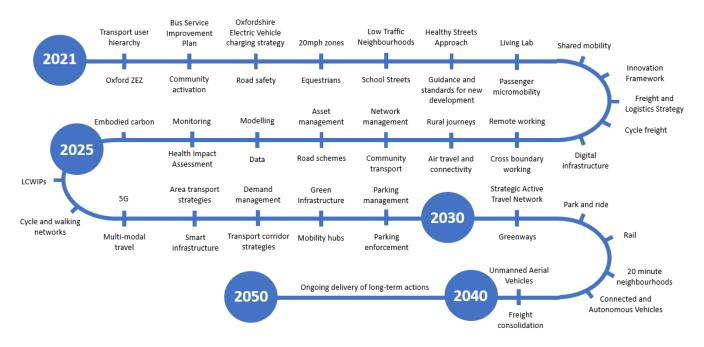


Figure 35 – LTCP implementation plan summary

Monitoring

Monitoring of the LTCP is important for us to track progress and ensure we are on track to deliver the vision. Monitoring will also help to inform future decision making by assessing the performance of schemes and the benefits they deliver.

In order to monitor the LTCP we have identified a set of key performance indicators (KPIs). An initial set of proposed measurables was included in the LTCP vision document. Feedback on these has been used to create the KPIs in this chapter.

As outlined in the monitoring policy, we will also work to create a tool which allows for the monitoring of individual housing developments and transport schemes to help to inform our understanding.

We intend to review the LTCP on an annual basis. As part of this, we will publish monitoring reports to demonstrate progress on delivering the LTCP, progress made against the headline targets and performance against the KPIs. This process will ensure that we are delivering the level of change required.

We have not identified specific targets for all of the KPI's. Instead, all policies and schemes are working towards delivery of our headline targets and mode specific targets in supporting strategies. The KPIs will help to provide more detail and identify potential areas for further work. As part of the review process, we will assess the effectiveness of the KPIs and look at other ways of reviewing data.

Focus area	KPI
Transport emissions	Road transport emissions (Mt CO2)
Walking and cycling	Percentage of residents walking / cycling utility vs leisure
	Number of walking / cycling trips
Physical activity	Percentage of adults / children meeting physical activity recommendations
Healthy Streets	Healthy Streets score improvements
Pood cofety	Total number of KSI
Road safety	Number of KSI per mode
	Number of bus passenger journeys
Public transport	Number of rail passenger journeys (rail station
	entries and exits)
	Number of park and ride passenger journeys
Digital connectivity	Percentage of premises with superfast broadband
Digital connectivity	Percentage of premises with full fibre broadband
Air quality	Transport emissions in Oxfordshire
Air quality	Years of healthy life lost due to air pollution
	Car vehicle miles in Oxfordshire
Private car	Number of car trips
	Number of registered battery electric vehicles
Road highways maintenance condition	Percentage of roads in good/fair/poor condition

Key Performance Indicators

Glossary

<u>A</u>

Areas of Outstanding Natural Beauty (AONB): A designated exceptional landscape whose distinctive character and natural beauty are precious enough to be safeguarded in the national interest⁹¹.

Automatic number plate recognition (ANPR): Technology that reads vehicle registration plates.

<u>B</u>

Battery Electric Vehicles (BEVs): A vehicle that uses an electric motor with energy stored in rechargeable battery packs.

<u>C</u>

Clean Air Zones (CAZs): An area where vehicles with higher tailpipe pollutant emissions are restricted or charged for access.

Community Safety Assessment (CSA): Assess the potential impact of schemes on community safety.

Connected and Autonomous Vehicle (CAV): Vehicles equipped to exchange information with surrounding environment and can operate in a mode which is not being controlled by an individual⁹².

COVID-19: An infectious disease caused by a newly discovered coronavirus. Responsible for a global pandemic in 2020-21.

<u>D</u>

Demand responsive transport (DRT): A flexible mode of transportation that adapts to the demands of its user groups⁹³.

Department for Transport (DfT): The government department responsible for the English transport network.

<u>E</u>

Electric bike (e-bike): Bicycles with a battery-powered assist.

Electric scooter (e-scooters): Motorised stand up scooter with an electric motor.

⁹¹ https://landscapesforlife.org.uk/

⁹² Automated and Electric Vehicles Act 2018

⁹³ Interreg Europe: Demand Responsive Transport

Electric vehicle (EV): A vehicle that uses an electric motor for propulsion, comprising BEV's, as well as plug-in hybrid electric vehicles that have an attached petrol or diesel engine to power the battery engine.

England's Economic Heartland (EEH): Partnership authority group, which functions as a non-statutory sub-national transport body.

Equalities Impact Assessment (EqIA): Process designed to ensure that a policy, project or scheme does not unlawfully discriminate against any protected characteristic.

F

Hydrogen Fuel-Cell Vehicles (FCEV): Electric vehicles with a hydrogen fuel cell system instead of a battery pack.

<u>G</u>

Green infrastructure (GI): A network of multi-functional green space and other green features, urban and rural, which can deliver quality of life and environmental benefits.

Gross Domestic Product (GDP): Monetary measure of the market value of all the final goods and services produced in a specific time period.

Н

Habitats Regulation Assessment (HRA): Refers to the several distinct stages of Assessment which must be undertaken to determine if a plan or project may affect the protected features of a habitats site⁹⁴.

Health Impact Assessment (HIA): Practical approach used to judge the potential health effects of a policy, programme or project on a population⁹⁵.

Heavy Goods Vehicles (HGV's): Commercial trucks that feature a gross combination mass of over 3500kg.

Hydrogen Fuel-Cell Vehicles (FCEV): Electric vehicles with a hydrogen fuel cell system instead of a battery pack.

Ī

Innovation Hub (iHUB): Oxfordshire County Council's innovation team.

Integrated Sustainability Appraisal (ISA): Assessment that combines the SEA, HIA, EqIA, CSA and HRA processes.

 ⁹⁴ <u>https://www.gov.uk/guidance/appropriate-assessment</u>
 ⁹⁵ <u>https://www.who.int/health-topics/health-impact-assessment#tab=tab_1</u>

Internal combustion engine (ICE): Vehicle that is powered using a traditional petrol or diesel engine.

Internet of Things (IoT): System of interrelated, internet-connected objects that are able to collect and transfer data over a wireless network without human intervention⁹⁶.

<u>K</u>

Key performance indicators (KPI's): A quantifiable measure of performance over time for a specific objective.

Killed or Seriously Injured (KSI): Standard metric used to measure road safety.

L

Light Goods Vehicles (LGV): Commercial trucks that feature a gross combination mass of under 3500kg.

Local Cycling and Walking Infrastructure Plans (LCWIPs): Strategic policy documents that identify improvements to active travel infrastructure at the local level.

Local Enterprise Partnership (LEP): Voluntary partnerships between local authorities and businesses.

Local Industrial Strategy (LIS): Documents that aim to increase regional economic productivity.

Local Transport and Connectivity Plan (LTCP): Oxfordshire County Council's new Local Transport Plan.

Local Transport Plan 4 (LTP4): Oxfordshire County Council's previous Local Transport Plan (2015-2031).

Low Traffic Neighbourhood (LTN): Residential areas where through motor traffic is prevented by traffic filters, whist still allowing access for cycling and other forms of micromobility.

Μ

Mobility as a Service (MaaS): The integration of various forms of transport services into a single mobility service accessible on demand⁹⁷.

N

National Nature Reserves (NNRs): Established to protect important habitats, species and geology, and to provide 'outdoor laboratories' for research.

⁹⁶ https://www.aeris.com/in/what-is-iot/

⁹⁷ https://maas-alliance.eu/homepage/what-is-maas/

New Roads and Streetworks Act (NRSWA): Provides a legislative framework for street works by contractors and works for road purposes.

<u>0</u>

Oxfordshire County Council (OCC): The county council for Oxfordshire.

Office of Rail and Road (ORR): The independent safety and economic regulator for Britain's railways and monitor of National Highways⁹⁸.

OUH Trust: Oxford University Hospitals NHS Foundation Trust

Oxford to Cambridge Arc (OxCam Arc): The Oxford to Cambridge Arc has been identified by the Government as a national economic priority. The Arc is formed of five ceremonial counties: Oxfordshire, Northamptonshire, Buckinghamshire, Bedfordshire and Cambridgeshire.

Oxfordshire Electric Vehicle Infrastructure Strategy (OEVIS): Strategy jointly produced by the Oxfordshire councils which sets out the policies and plans to realise our vision for EV charging in Oxfordshire.

Oxfordshire Growth Board: A joint committee of the six councils of Oxfordshire together with key strategic partners.

Oxfordshire Knowledge Spine: Key north-south corridor that covers Bicester, Oxford and Science Vale.

Oxfordshire Mobility Model (OMM): The new strategic transport model for Oxfordshire.

Oxfordshire Rail Corridor Study (ORCS): Rail study that was funded and progressed as a partnership between the Department for Transport, local stakeholders and the rail industry.

Oxfordshire Strategic Model (OSM): The previous strategic transport model for Oxfordshire.

<u>P</u>

Park and Ride (P&R): Parking facilities with public transport connections that are located outside of city/town centres.

Public Rights of Way (ProW): Network of routes where public use is legally protected.

<u>S</u>

⁹⁸ https://www.gov.uk/government/organisations/office-of-rail-and-road

S278 Agreements: A section of the Highways Act that allows developers to enter into a legal agreement with the council to make permanent alterations or improvements to a public highway, as part of a planning approval.

Sites of Special Scientific Interest (SSSI): Formal conservation designation, usually it describes an area that's of particular interest to science due to the rare species of fauna or flora it contains.

Strategic Active Travel Network (SATN): Oxfordshire County Council project aimed at providing a county-wide approach to walking and cycling connectivity.

Strategic Environmental Assessment (SEA): Assessment that aims to ensure environmental and other sustainability aspects are considered effectively in policy making.

Strategic Road Network (SRN): Roads managed by National Highways comprising motorways and some A roads.

Sustainable drainage systems (SuDS): Designed to manage stormwater locally (as close its source as possible), to mimic natural drainage and encourage its infiltration, attenuation and passive treatment⁹⁹.

T

Transport Systems Catapult (TSC): One of eleven elite technology and innovation centers established and overseen by the UK's innovation agency, Innovate UK. Now known as the Connected Places Catapult.

<u>U</u>

Ultra-Low Emission Zone (ULEZ): The charging low emission zone in central London.

Unmanned Aerial Vehicles' (UAV): Remote-controlled aircraft or small aerial devices which do not have an on-board pilot.

<u>Z</u>

Zero Emission Vehicles (ZEV): A vehicle which emits 0g of carbon dioxide from the tailpipe per kilometre travelled.

Zero Emission Zones (ZEZs): An area where all vehicles except those with zero tailpipe emissions are restricted or charged.

⁹⁹ <u>https://www.local.gov.uk/topics/severe-weather/flooding/sustainable-drainage-systems#:~:text=Sustainable%20drainage%20systems%20(SuDS)%20are,infiltration%2C%20attenuation%20and%20passive%20treatment.&text=With%20this%20in%20mind%2C%20the,SuDS%20should%20always%20be%20considered.</u>

Appendix 1 - Health Impact Assessment of infrastructure schemes checklist

As outlined in policy 12, we are proposing to expand the use of Health Impact Assessments (HIAs). This checklist has been designed to support HIAs. It provides questions to consider when assessing a proposal. The questions are not exhaustive, and not all questions will be of relevance to all proposals.

These questions are included in an assessment tool which will be shared with relevant stakeholders for use at different stages of scheme development. The assessment should be undertaken as early as possible in the development process so that potential health gains can be maximised and any negative impacts mitigated.

When assessing schemes using the tool, schemes are scored from -1 to +4:

- -1 = Makes current situation worse
- 0 = No change to current situation, out of the scheme's control or not relevant
- 1 = Slight improvement
- 2 = Notable improvement
- 3 = Drastic improvement
- 4 = Gold standard

Where a full HIA is to be conducted, the scope should be agreed with the County Council public health team and be informed by local guidance on use of HIAs.

Key requirements and principles of LTN 1/20					
	Routes provide the shortest and fastest way of travelling from place to place and getting to the site.				
Direct	Cycle routes flow, feeling direct and logical.				
	Access control measures, such as chicane barriers and dismount signs, are not used.				
	Cyclists are physically separated and protected from high volume motor traffic.				
Pedestrians are physically separated and protected from volume motor traffic.					
Safe	There is a high level of safety between active travel modes (i.e. pedestrians and cyclists can coexist safely and with adequate space).				
The scheme area is perceived to be safe from a person perspective e.g. crime.					
	Cycle infrastructure should be accessible to everyone, taking into account all age groups, disabilities etc.				
Comfortable	Routes are monitored and maintained to a high standard.				
Comfortable	Surfaces must be hard, smooth, level, durable, permeable and safe in				
	all weathers.				
	Schemes must be easy and comfortable to ride.				
Attractive	Environment should be attractive and stimulating.				
Allactive	Environment should be free from litter and vandalism.				
Coherent	People must be able to reach their destinations easily.				

Checklist questions

	Schemes must be legible, understandable and easy to navigate.				
	Schemes must be clearly and comprehensively signposted and				
	labelled.				
	Schemes must be consistent and of high quality.				
	Cycle infrastructure caters for a significant number of cyclists, and for				
	non-standard cycles.				
Other	Cycle infrastructure must join together, or join other facilities together				
Uner	by taking a holistic, connected network approach.				
	Provision of secure and accessible cycle parking.				
Additional I	requirements taken from the Healthy Place Shaping Infrastructure Ranking Tool				
	Opportunities for active travel have been provided and/or enhanced.				
	The needs of children are met.				
	The needs of older people are met.				
	The needs of minority groups such as the LGBT and BAME				
	communities are met.				
	The needs of those with mental or physical disabilities are met.				
	The needs of users from areas of deprivation have been met.				
	The scheme increases access to natural and green spaces, sports				
	and recreational areas/land.				
	The scheme adopts measures to tackle the impacts of climate change e.g. use of SUDS as flood protection and tree planting for shading. The scheme creates a safe environment which promotes good				
	physical and mental health, on approach to the scheme location				
	(where applicable). The scheme creates a safe environment which promotes good				
	physical and mental health, while within the boundary of the scheme.				
Other	Infrastructure enhances and protects connectivity between communities, destinations and places e.g. enhanced connectivity				
	between homes, businesses and services, community spaces and the				
	20-minute neighbourhood'.				
	The scheme promotes social interaction between a wide range of				
	users at different times e.g. there are places to stop, rest and interact				
	with other people.				
	Integrates green and blue infrastructure, protects biodiversity, natural				
	capital and climate resilience into scheme design and maintenance				
	e.g. green walls, planters, water (where applicable).				
	The impacts on health and wellbeing have been mitigated and reflected in the design.				
	Health and health enabling infrastructure are referenced in the				
	scheme objectives as something that will receive dedicated focus in				
	the design.				
	The design contract requires the delivery of Active Travel				
	infrastructure (where applicable).				
	The construction contract requires the delivery of Active Travel				
	infrastructure (where applicable).				

Appendix 2 – Guidance and standards for new developments

Connectivity between new developments and existing settlements

- Plan at an early stage and deliver direct and safe connections which prioritise access on foot, bike or bus between neighbouring settlements and places of employment, retail, education and leisure facilities. This includes improving existing cycling and walking infrastructure that link the development to neighbouring communities.
- New roads and junctions (including signals and roundabouts) to developments need to prioritise walking, cycling and public transport so that there is sustainable access for residents and businesses.
- New roads and junctions need to be futureproofed in line with the Innovation Framework.
- New roads should be designed in accordance with DfT's 'Manual for Streets', and Oxfordshire County Councils Street Design Guide.
- New streets should be designed in accordance with the Healthy Streets Approach.
- Implement traffic calming measures including 20 mph limits on sustainable routes to new developments to ensure safety.
- Excellent access to interchanges with other transport networks such as rail and park and ride hubs need to be designed and delivered early in the development.
- Plan ahead for future sustainable links where there are potential development extensions.
- Consider measures for deliveries to be deployed in a sustainable way e.g. freight consolidation to reduce impacts of larger vehicles in residential areas.

Connectivity within the new development

- Comprehensive networks for cycling, walking and public transport which offer direct, continuous and uninterrupted routes to facilities need to be delivered in Phase 1 of the development.
- Spatial planning should aim to deliver well connected, walkable 20-minute neighbourhoods with facilities within the development that reduce the need for travel.
- Walking and cycling routes should be safe (consider surveillance, sight lines, lighting), convenient (consider directness, design speeds, minimise need to stop or divert), well landscaped, and designed to provide an inclusive street environment that meets the needs of people from early to later life.
- Wayfinding should be installed to promote movement on foot/by bike and needs to be designed to encourage residents to use active travel for short trips.
- Filtered permeability and low traffic neighbourhoods should be included, making cycling and walking routes more direct and attractive than using a car.

• Ensure the needs of those walking, including older or disabled residents, are fully considered, such as the need for shade and shelter (e.g. trees), gradients and seating for rest on the way.

Access to local facilities, services and employment

- Create easy access on foot/by bike to facilities within the development that enable social interaction and reduce the need to travel.
- Provide effective digital connectivity to enable home working and include flexible work/office space.
- Cycle parking that meets our best practice requirements (Appendix 3) and considers different users and types must be built into all new developments as the first consideration so that it is at least as easy to use a cycle as use a car.
- Where car parking is provided, an effective network of EV charging should be included following standards set out in OEVIS and access provided to an electric car club.
- Provide suitable parking for motorcycles that meets our best practice requirements.
- Limit car spaces for each household, including consideration of car free developments and encourage provision of well-designed parking courtyards with good surveillance.
- Restrict non-residential parking to a minimum, consider implementation of complementary parking restrictions and design so that they can be easily repurposed for other uses.
- Provide frequent, reliable and easily accessible public transport to local facilities, employment and nearby town centres.
- Create a positive bus environment, including real-time information at stops, accessible, safe and well-lit bus shelters which facilitate modal interchange by providing cycle parking at key bus stops.

Access to communal spaces, including green or blue spaces

- Provide easy access to a network of open and green spaces (within a 10minute walk) to enhance health and wellbeing. These should provide a mix of formal play spaces and informal open space that promotes biodiversity.
- Integrate planting to provide shade and shelter into walking and cycling routes and on structures like bus stops.
- Consider the location of green infrastructure to help improve air quality and carbon sequestration.
- Provide seating so that there are regular opportunities to stop and rest and lighting to increase accessibility and safety of green spaces.
- Provide safe access to high quality communal spaces that have been inclusively designed and promote social interaction.
- Link footpaths and cycle routes within the development with existing rights of way to facilitate access to neighbouring countryside.

Appendix 3 – Parking guidance

Cycle parking

Providing more convenient, secure and accessible cycle parking will be a critical part of increasing cycling in the county and making it a natural first choice for journeys. Considering different users and types of cycle parking will be an essential part of this.

Cycle parking needs to be provided both at the start of a cycle journey from home and at the end of the cycle journey. Destinations include town and district centres, workplaces, shops, train stations, colleges or schools, local parks, places of worship, restaurants and other leisure centres such as cinemas. There should also be visitor cycle parking for people visiting residences, particularly blocks of flats.

Destination cycle parking is broadly divided into 2 types:

- Short term people making short visits such as to shops
- Long term people leaving bicycles unattended for most the day or overnight

Residential cycle parking is also key to promoting cycling. People using their cycles every day value convenience and ease of access, which means having cycles very near the front door. Those with more valuable bikes or who ride less frequently may put a higher value on security. In terraced streets and by blocks of flats, on-street cycle parking is one option.

These types have different requirements and so different solutions are required. There are also different types of cycle that need to be considered. For example, children's cycles, tricycles, cargo bikes and bicycles with panniers or baskets.

We expect local district councils to set out appropriate levels of cycle parking provision for all residential and non-residential developments, in line with cycling targets and the need to encourage more cycling.

To ensure these considerations are made and that suitable cycle parking is provided, we are setting out the following requirements which will need to be met by any new cycle parking, be it new developments or retrofitting schemes. In line with our transport user hierarchy, cycle parking should be considered first and should be:

- **Convenient** placed as close to main entry/exit points as possible and generally nearer than non-disabled car parking
- Visible
- Easy to access, so that one can easily ride all the way to the cycle parking
- Secure and safe, in terms of both the user and cycles, including lighting and surveillance
- Protected from weather long stay parking should always be covered
- Fit for purpose
- Well managed and maintained
- Suitable for all users including consideration of age, physical ability and type of bicycle

Motorcycle parking

In line with our transport user hierarchy, motorcycle parking should be considered ahead of private car parking. Motorcycle parking has the same considerations as cycle parking and should also meet the cycle parking requirements above.

As part of our broader work on parking we will review and map current motorcycle parking. We will make the mapped data available publicly so that facilities can be easily located. This review will also help to identify gaps in provision and guide future work.

In the short term, we have provided a high level summary of existing motorcycle parking and costs below:

District	Marked bays	Cost
Oxford City	Oxpens Broad Street St Ebbes St Giles Oriel Square Thornhill Park and Ride	Free to use designated on-street parking and any car park except Gloucester Green underground car park
Cherwell	Banbury Bicester Kidlington	Free in designated motorcycle area
South Oxfordshire	Didcot Henley Wallingford	Free to use any car park
Vale of White Horse	Abingdon Faringdon Wantage	Free to use any car park
West Oxfordshire	Witney Chipping Norton	Free to use any car park

Other forms of micro-mobility

Depending on future legislation, we will expect provision for parking of other forms of micro-mobility. Kick scooter and E-scooter parking is space efficient. Many primary schools already provide for kick scooter parking.

Zero emission vehicle parking

Many households in Oxfordshire have no access to private off-road parking, and subsequently have limited or no access to home charging for BEV's. This is a significant barrier to BEV uptake for many households.

Oxfordshire County Council, as the local highways authority, recognises the need to enable safe access to BEV charging for residents who must park their car on the public highway. In line with the OEVIS, our priorities for enabling this will be in the first instance seeking to create off-street charging hubs. Where this is not possible, we will explore low impact on-street charging solutions and then on-street charging bollards.

Private car parking

As outlined in our vision, we are seeking to reduce the number of unnecessary private vehicle journeys. Parking policy changes are one way in which this can be achieved, particularly for shorter journeys which residents could walk or cycle.

One example of this is the Oxford workplace parking levy (WPL) which is currently being progressed. Following implementation of the Oxford WPL we will consider further WPL's across the county. Other parking policy changes we will explore are the extension of controlled parking zones (CPZs), higher parking charges in town centres and the removal of on-street parking spaces for other purposes.

We also expect district authorities to set parking standards for residential and nonresidential developments that support the LTCP objectives. This includes encouraging car free developments. For instance, in Oxford, all new residential developments in a CPZ will only provide disabled parking provision.

Governance

To ensure clear direction of emerging Parking Strategies and Policies, 2 tiers of governance are in place to provide oversight and co-ordination with other agencies. The first is a parking board attended which is represented by different departments and stakeholders from multiple agencies. The second is the Parking Steering Group represented by elected county councillors who review decisions and proposals presented by the Parking Board.

Fees and charges

The management of parking is one of the most effective means of tackling congestion and its worst effects. Well planned location, availability, price and enforcement of parking can contribute significantly to easing traffic flows, especially in the peak periods, making all journeys more reliable.

Fees and charges are reviewed on an annual basis to ensure they continue to meet the council's objectives by ensuring the parking service to remains financially secure.

Coach parking

Oxford's unique character as a leading university city and a historic centre sets it apart from the rest of the county and attracts much more travel than most towns or cities of comparable size. Tourism, business and academia are vital to the economy and 35% of the county's jobs are in the city

Throughout the year thousands of coach journeys are made into the city centre to drop off and pick up visitors to the historic parts Oxford.

There are currently three main drop-off and pick up points within the city centre, but these are less than ideal often with associated complaints around air quality and congestion where coaches do not move on and sit with their engines idling.

The county and city council face both short and long-term challenges to find a balance of welcoming coach visitors to the city but protecting the environment within the city centre.

We will develop a comprehensive coach parking strategy that takes into account all relevant factors and evidence. The identified solutions will link and complement existing core strategies such as the planned Zero Emissions Zone and Connecting Oxford.

Appendix 4 – Implementation plans

Кеу			
Planning			
Delivery			

Estimated Cost				
VL - <£100k				
L - £100k - £1m				
M - £1m - £5m				
H - £5m - £30m				
VH - £30m+				

Walking and cycling

Policy	Cost	Up to 2025	2025 - 2030	2030 - 2040	2040 - 2050
Transport user hierarchy	VL				
Cycle and walking networks	Н				
LCWIPS	н				
Strategic Active Travel Network	VH				
Greenways	VH				
Community activation	VL				

Healthy place shaping

Policy	Cost	Up to 2025	2025 - 2030	2030 - 2040	2040 - 2050
Healthy Streets Approach	VL				
Health Impact Assessment	VL				
Guidance and standards for new developments	VL				
Low Traffic Neighbourhoods	М				
20-minute neighbourhoods	VL				
School Streets	L				

Road safety

Policy	Cost	Up to 2025	2025 - 2030	2030 - 2040	2040 - 2050
Road safety	Н				
20mph zones	М				
Equestrians	L				

Public transport

Policy	Cost	Up to 2025	2025 - 2030	2030 - 2040	2040 - 2050
Bus strategy	VH				
Community transport	L				
Park and Ride	VH				
Rail	VH				

Air travel and connectivity	VL	
Multi-modal travel	М	
Mobility Hubs	н	

Digital connectivity

Policy	Cost	Up to 2025	2025 - 2030	2030 - 2040	2040 - 2050
Digital infrastructure	L				
5G	L				
Remote working	VL				

Environment, carbon and air quality

Policy	Cost	Up to 2025	2025 - 2030	2030 - 2040	2040 - 2050
Embodied carbon	VL				
Clean Air / Zero Emission Zones	L				
Zero emission vehicles	L				
Green Infrastructure	VL				

Network, parking and congestion management

Policy	Cost	Up to 2025	2025 - 2030	2030 - 2040	2040 - 2050
Network management	М				
Asset management	М				
Parking management	М				
Parking enforcement	М				
Demand management	М				
Road schemes	VH				
Smart infrastructure	М				

Innovation

Policy	Cost	Up to 2025	2025 - 2030	2030 - 2040	2040 - 2050
Passenger micromobility	М				
Shared Mobility	М				
CAV	н				
UAV	н				
Living Lab	М				
Innovation Framework	VL				

<u>Data</u>

Policy	Cost	Up to 2025	2025 - 2030	2030 - 2040	2040 - 2050
Data	L				
Modelling	L				
Monitoring	L				

Freight and logistics

Policy	Cost	Up to 2025	2025 - 2030	2030 - 2040	2040 - 2050
Freight and logistics strategy	L				
Freight consolidation	н				
Cycle freight	М				

Regional connectivity

Policy	Cost	Up to 2025	2025 - 2030	2030 - 2040	2040 - 2050
Regional connectivity and cross boundary working	VL				

Local connectivity

Policy	Cost	Up to 2025	2025 - 2030	2030 - 2040	2040 - 2050
Area transport strategies	Н				
Transport corridor strategies	Н				
Rural journeys	М				

Appendix 5 – LTP4 Area Strategy progress review

Witney Area Strategy

Policy	Published Text	2021 Update / Context / Situation
N/A	This Area Strategy is being developed alongside the emerging West Oxfordshire Local Plan. Growth proposals from the WODC Pre-submission Draft Local Plan 2011-2031 (March 2015) comprise 3,700 new homes in the Witney sub area by 2031. Three Strategic Development Areas are identified: 1,000 homes at West Witney, 400 at East Witney and 1000 homes at North Witney.	West Oxfordshire Local Plan was adopted in 2018. Comprise 4,702 new homes in the Witney sub area by 2031. Update to the Strategic Development Areas are identified: 450 at East Witney and 1400 homes at North Witney.
	An all-movement at-grade junction on the A40 at Downs Road, related to the West Witney strategic housing and employment site to provide a new access to the A40 for businesses and residents to the west of the town;	An all-movement at-grade junction on the A40 at Downs Road was completed as part of the West Witney Strategic Housing and Employment development site in August 2018.
Policy WIT 1	West-facing slip roads at A40 Shores Green junction and improvements to the B4022 Oxford Hill junction with Jubilee Way and Cogges Hill Road to be delivered by housing development at East Witney. Complementary measures in the surrounding rural area may also be sought to support this scheme.	A40 Shores Green West Facing Slips - Growth Deal Scheme Years 2 to 5. During 2021 the preferred option was identified and consulted upon.
	A feasibility and viability assessment of West End Link Road 2 (WEL2), a new road bridge crossing the River Windrush.	No change.
	Re-designating the A4095 via Jubilee Way, Oxford Hill, A40, Ducklington Lane and Thorney Leys so through traffic travels around the edge of the town rather than through it;	No change.
Policy WIT 2	Implementing schemes to deter through traffic from using Bridge Street and the Woodstock Road.	No change.
	Improving the environment in the town centre by reducing congestion, and enhancing the Air Quality Management and Conservation Areas.	No change.
	Discouraging undesirable routing of traffic by improving directional signs.	No change.
Policy WIT 2	Protecting the line of the Shores Green Slip Roads and promoting its safeguarding in the Local Plan.	No change.
Policy WIT 3	Continuing to safeguard land for the proposed West End Link stage 2 pending adoption of the WODC Local Plan.	West Oxfordshire Local Plan was adopted in 2018 and safeguards the land for West End Link stage 2.

	Ensuring development at North Witney is served by a Northern Distributor Road running from Woodstock Road to Hailey Road.	No change.
Policy WIT 4	Improving the frequency of bus services by using pump priming funding from new developments: i. Between Witney to Oxford; including City Centre, Oxford rail station, hospitals and Oxford Brookes University; ii. Between Woodstock and Burford via Hanborough rail station and Witney; iii. Between Witney's main residential and employment areas;	No change.
	Implementing measures to reduce delays to bus services i. through Witney particularly along Corn Street, Market Place, Bridge Street and Newland; ii. joining the A40 eastbound at B4044 Shores Green	No change.
	Improving the environment and quality of bus stops along these routes, pedestrian and cycle paths to them and the facilities available such as cycle parking.	No change.
	Providing a cycle premium route between Witney and Carterton, as part of the B4477 improvement scheme.	No change.
	Seeking funding from new development sites to ensure they are served by high quality walking and cycling routes to access off-site amenities.	No change.
Policy WIT 5	Conducting walking and cycling network assessment studies/Cyclability Audits to: a) Develop a network of high quality, continuous cross town cycle routes linking residential and employment areas; b) Improving local cycle routes from residential areas to schools; c) Improving conditions and infrastructure for pedestrians and cyclists in Bridge Street, the town centre and Station Lane areas.	No change.
Policy WIT 6	Secure strategic transport infrastructure contributions from all new development based on the contribution rate per dwelling or per m2 for non-residential developments.	No change.
Policy WIT 7	Secure strategic public transport service and infrastructure contributions based on the contribution rate per dwelling or per m2 for non-residential developments	No change.

*Policy WIT6 was previously removed as it was the A40 Science Transit 2 Policy which is now contained in the A40 Route Strategy chapter

Carterton Area Strategy

Policy	Published Text	2021 Update / Context / Situation
N/A	This Area Strategy is being developed alongside the emerging West Oxfordshire Local Plan. Growth proposals from the WODC Pre-submission Draft Local Plan 2011-2031 (March 2015) comprise 2,600 new homes by 2031 in the Carterton sub area.	West Oxfordshire Local Plan was adopted in 2018. Comprise 2,680 new homes in the Carterton sub area by 2031.
	Improve the B4477 between Carterton and A40 at Minster Lovell, which includes provision of cycle premium route, and upgrade from B classification road to A classification.	No change.
Policy CA1	Promote west facing slip roads at A40/B4477 Minster Lovell junction	No change.
	Continue to work with RAF Brize Norton to establish the implications of Programme Gateway on the existing transport network.	No change.
	Improving the frequency of bus services between Carterton, Witney and Oxford; including City Centre, Oxford rail station, hospitals and Oxford Brookes University;	No change.
Policy CA2	Providing bus stops close to the RAF Main Gate;	No change.
	Improving the environment and quality of bus stops along these routes, pedestrian and cycle paths to them and the facilities available such as cycle parking.	No change.
	A high quality cycleway from the employment and residential areas in the north and east of the town to Carterton town centre via Brize Norton Road;	No change.
	High quality cycle links from the west of the town to the town centre;	No change.
	Establishing a network of high quality local cycle routes throughout Carterton;	No change.
	Work with RAF Brize Norton to improve traffic flow for all modes at RAF Brize Norton's Main Gate including pedestrian and cycle routes;	No change.
Policy CA3	Support for the redevelopment of Ministry of Defence housing stock within Carterton to provide excellent pedestrian access throughout the redeveloped site and clear pedestrian links to facilities across the town, including, where financially practical, the removal of the Upavon Way pedestrian subway;	No change.
	Providing a high quality cycle premium route between Carterton and Witney as part of the B4477 improvement scheme; and	No change.
	Seeking funding from new development sites to ensure they are served by high quality walking and cycling routes to off-site amenities	No change.
Policy CA4	Reduce queuing traffic and improve the environment in the town centre;	No change.
	Discourage undesirable routing of traffic by improving directional signs and traffic calming	No change.

	measures.	
Policy CA5	Secure strategic transport infrastructure contributions from all new development based on the contribution rate per dwelling or per m2 for non-residential developments.	No change.
Policy CA6	Secure strategic public transport service and infrastructure contributions based on the contribution rate per dwelling or per m2 for non-residential developments.	No change.

A40 Corridor Strategy

Policy / Section	Published Text	2021 Update / Context / Situation
Paragraph 5	The A40 strategies are being developed alongside the emerging West Oxfordshire Local Plan. Growth proposals from the WODC Pre-submission Draft Local Plan 2011-2031 (March 2015) comprise provision of at least 10,500 homes between 2011 and 2031.	The WODC Local Plan was adopted in 2018 and committed at least 15,950 homes between 2011 and 2031.
Paragraph 6	Following the Examination in Public (EiP) of West Oxfordshire's Local Plan in 2015 the District are considering options to increasing the level of housing growth, as recommended by the Inspector. These proposals will be considered within the context of transport schemes for the A40.	Following the Examination in Public (EiP) of West Oxfordshire's Local Plan in 2015 the district did increase the level of housing growth across the district, as identified in the adopted West Oxfordshire's Local Plan 2018.
Paragraph 7	Following the publication of the Oxfordshire Strategic Housing Market Assessment (SHMA), which identified a need for 28,000 new homes for Oxford within the period 2011-31, the Oxfordshire councils have agreed a working assumption of 15,000 homes as the scale of Oxford's unmet need to be planned outside the city.	The SHMA led to an allocation of Oxford's unmet housing need being allocated in the West Oxfordshire Local Plan 2018.
Paragraph 8	Two strategies are outlined below for the A40. The first, A40 Science Transit 2, will deliver a package of schemes providing short term relief to the A40 by 2021. These improvements are unlikely to wholly resolve the current capacity issues on A40. Therefore a long term strategy for improving the A40 is currently being developed.	Two strategies have now been adopted by the council the A40 Science Transit 2 package (funded from Local Growth Fund) and the A40 Smart Corridor (funded from Housing Infrastructure fund) and referenced in the WODC Local Plan 2018.
Paragraph 10	In the short term we have been provisionally awarded £35 million from the Government's Local Growth Fund for public transport improvements in the A40 corridor for delivery between 2019 and 2021.	A40 Science Transit funded by the LGF time frames have been revised to align with the A40 Smart Corridor Project from 2021 to 2024
Policy A40	A Park and Ride car park on the A40 corridor at a location to be determined through the county council's Park & Ride study, due to be published in spring 2016;	A Park and Ride car park on the northside of the A40, west of Cuckoo Lane corridor has been identified.
Policy A40	Junction improvements along the A40 corridor between Witney bypass and Eynsham roundabout, including bus priority on the approach to Swinford Toll bridge;	Superseded by A40 Smart Corridor; and bus priority on the approach to Swinford Toll bridge has been dropped as it is not feasible.

POLICY A40	The County Council has secured City Deal funding to improve Wolvercote roundabout and Cutteslowe roundabouts in north Oxford (to be completed winter 2016).	City Deal funding was used to improve Wolvercote and Cutteslowe roundabouts in 2016.
Paragraph 14	Some funding has also been secured for a new link road between the A40 and A44, which will provide improved access from west Oxfordshire to the A44 & A34, avoiding Wolvercote roundabout.	Funding reallocated to other projects.
Investing in the A40 - Long Term Strategy	The Council has committed to investigate in detail a combined scheme for further feasibility comprising a package of measures: i) a dual-carriageway from Witney to a park and ride at Eynsham ii) bus lanes in both directions along the A40 from a park and ride at Eynsham to the Duke's Cut canal bridge approaching Wolvercote roundabout iii) provision of high quality cycleways along the length of the route.	Package of measures revised to: i. A dual-carriageway from Witney to a park and ride at Eynsham; ii. Bus lanes in both directions along the A40 from a park and ride at Eynsham to the Duke's Cut; canal bridge approaching Wolvercote roundabout iii. Bus priority eastbound at Duke's Cut canal bridge; iv. Provision of high quality cycleways along the length of the route.
Figure 2: Investing in the A40 corridor Iong term strategy.	See figure.	In addition – we anticipate the strategic development sites to provide additional infrastructure to this strategy, namely the Salt Cross Western Roundabout Access, and the Cuckoo Lane walking and cycling underpass between Saltcross and Eynsham. Both have a significant impact on how the A40 functions going forward.

Banbury Area Strategy

Policy	Published Text	2021 Update / Context / Situation
	Promotion of Bankside.	Chicanes have been removed. Full strategy review will consider the role of various roads in the town.
	Traffic management along A361 the South Bar Street/ Horsefair corridor.	Removed from current strategy but will need to be reconsidered in the strategy review.
	Bridge Street/ Cherwell Street eastern corridor improvements.	No change.
BAN1	Bloxham Road (A361)/ South Bar Street improvements.	No change.
27.000	Provision of A361 Bloxham Road to A4260 Oxford Road Spine Road.	Eastern end is now in place.
	Relief to Hennef Way – north-facing slip roads off Southam Road.	No change.
	Hennef Way/ Southam Road improvements.	No change.
	Hennef Way/ Concord Avenue improvements.	No change.
	Hennef Way/ Ermont Way improvements.	No change.

	Ermont Way/ Middleton Road improvements.	No change.
	Increasing the capacity of junctions along Warwick Road (B4100).	Consultants currently working to investigate.
	Bloxham Road (A361) junction with Queensway and Springfield Avenue improvements.	These junctions are currently being looked at, along with complementary measures in other parts of Easington.
	A361 Southam Road junction with Castle Street and Warwick Road improvements.	Currently being delivered.
	Provision of a link road east of M40 Junction 11 (Overthorpe Road to A422).	Developers are looking to deliver the road.
	Investigating the impact of; (i) a link road crossing from Tramway Road to Higham Way, (ii) a link road from Chalker Way at central M40 site to Bankside (crossing either the railway, river and/or canal), (iii) a south east link road	Option (i) was assessed and removed as not deliverable. The South East Link Road and other options still remain ambitions.
	Reviewing the highway signage on routes into the town centre to sign north-south through-traffic away from sensitive areas of the town centre and promote appropriate route choices at key decision-making junctions.	No change.
	A car park review and improvements, and provision of car park matrix signs.	No change.
BAN2	Promoting a bus route serving Bretch Hill>Banbury Town Centre>Rail Station (at Higham Way)>Thorpe Way>Wildmere Road>Banbury Gateway Retail Park. This scheme will explore the option of opening a bus-only route from Alma Road to Thorpe Way in order to provide bus journeys direct to the employment site. New bus stops will be introduced along the route.	Initial attempt failed as didn't have a solution in Thorpe Way but remains a key route to achieve.
	Undertaking feasibility work into the costs and benefits of routing buses through the pedestrianised town centre.	No change.
	Conducting, in line with the Banbury Masterplan, a comprehensive review of bus interchange facilities including the functionality of the bus station.	No change.
	Conducting, in partnership with bus operators, a comprehensive review of town wide bus services to identify short, medium- and long-term route changes (including any infrastructure requirements) to provide direct commercial bus routes from residential areas, via the town centre to the employment areas.	No change.
	Identifying suitable routes into and through the town centre.	No change.
	Opening Tramway Road as an access for cars into and out of the station car park and access to the Canalside development.	Delivering through Growth Deal.
	Exploring opening Station Approach to through bus services via Tramway Road.	Delivering through Growth Deal.
	Developing inter-urban services through enhancement of existing bus services or new services.	No change.
	Seeking funding from new development sites to ensure they are served by high quality commercial public transport services.	No change.

	We will work with our strategic partners to develop Banbury Station as a transport interchange. This is likely to involve re-designing the station forecourt to create an interchange that will feature a taxi rank; better cycle access and facilities (including secure cycle storage); an improved route to the station for people on foot, and improved public realm giving a sense of arrival.	Supported through funding for cycle racks and some improvements through Tramway scheme.
BAN3	We will improve walking, cycling and public transport links to the station in order to meet future demand and to better connect the station to the town.	LCWIP, access to stations work and Wayfinding project will help to deliver improvements.
	Increase the variety of bus services passing the rail station, including exploring opportunities to route buses via Higham Way, and from Tramway Road to Station Approach.	This will be delivered through the Tramway, Bankside improvements and Salt Way link road.
	We will seek to maximise the opportunities national rail electrification proposals could bring to improving the transport networks, particularly at Bridge Street and around the rail station.	No change.
	Seek funding from new development sites to ensure they are served by high quality walking and cycling routes to off-site amenities.	A number of s278 schemes delivered.
BAN4	Conduct walking and cycling network assessment studies and prioritise improvements to deficiencies in the networks.	Town centre walking audit completed 2018; LCWIP being carried out at the moment.
	As identified in the Cherwell Local Plan 2011-2031 (part one) seek new pedestrian and cycle bridges, as part of the Canalside development, crossing the Oxford Canal and River Cherwell which will connect the rail station to the town centre.	One delivered by Longford Park; another secured through development on Canalside; on-going work to deliver the rest.
	This policy supports delivery of the Sustainable Transport Strategy.	N/A.
BAN5	We will seek mitigation from the impact of High Speed 2 (HS2) construction traffic across North Cherwell and Banbury.	Mitigation delivered at Wardington and Junction 11
BAN6	Oxfordshire County Council is working towards establishing a strategic Transport Contribution rate for developer funding, which will be adopted in a future update of this strategy.	No change.

Science Vale Area Strategy

Policy	Published Text	2021 Update / Context / Situation
		A 'hamburger' link was delivered under the A34, with widening across the roundabout, which opened in May 2015.
	development.	The updated area strategy will consider further improvements at Milton Interchange given the significant growth planned for the area.

SV 1.2	attract investment. Interchange given the significant growth planned	
SV 1.3	Delivering south-facing slips and investigating the provision of a new Park & Ride and bus priority measures at Lodge Hill Interchange, Abingdon. The provision of a full movement interchange will improve capacity and accommodate additional traffic from potential future development. A new Park & Ride will enable more trips into Oxford to be made by bus and alleviate congestion on Oxford's approach roads.	Funding has been awarded via Homes England along with S106 contributions in Abingdon to deliver the scheme. The scheme is currently in the design phase. The Lodge Hill Park & Ride is awaiting evaluation and review to establish commercial viability before a business case can be put together for this scheme.
SV 1.4	Developing Didcot Parkway station into a 'state-of-the-art' multi-modal interchange, to meet demand from new development and improved rail services. This includes a multi-storey car park, station access from the north, grade separation and a new station building.	The multi-storey car park was officially opened July 2019 and the cycle hub opened March 2021. We continue to work with the Didcot Garden Town team, further consideration will also be given to this policy in the updated Local Transport and Connectivity Plan once completed.
SV 1.5	Working with Network Rail and other partners to support the overhead electrification of the Great Western Mainline.	Electrification was delivered by end of 2017.
SV 1.6	Providing clear signage across Science Vale and establishing a clear hierarchy of routes to assist with way finding for all modes of transport.	This is being reviewed as part of several schemes in the area.
SV 1.7	Promoting the provision of a station at Grove, working with partners as part of a wider proposal to improve rail connectivity with Didcot and neighbouring areas, such as Swindon and Bristol, and in the longer term with East-West Rail to Milton Keynes.	On-going. Grove station identified as a potential infrastructure intervention in the Oxfordshire Rail Corridor Study (ORCS).
SV 1.8	Promoting an improved level of rail service at Didcot Parkway, seeking a minimum of four trains per hour to Oxford and Bicester, and securing future direct services to Birmingham and Heathrow airports as new rail infrastructure comes forward.	On-going. The ORCS has been completed to identify opportunities to enhance rail usage. The Oxford Phase 2 works have been identified as the critical next step to delivering the 2024 ambitions. A portfolio of interventions is required to deliver the 2028 ambitions, some of which can be associated with individual service enhancements, but the majority represent a comprehensive system upgrade between Oxford North Junction and Didcot.
SV 1.9	Promoting greater presence, accessibility and an improved level of rail service at Culham Station. To improve accessibility for the local area and Culham Science Centre and to encourage further business investment.	Ongoing. Supporting growth in seven Oxfordshire hubs by improving inter-connectivity is a key theme of the ORCS. The hubs identified include Culham.
SV 1.10	Promoting an improved and fully integrated public transport system with bus priority measures, linking Science Vale with innovation hubs and research locations in Oxford, in accordance with Science Transit and the Oxfordshire Bus Strategy.	On-going.

SV 1.11	Promoting the efficient transport of freight, using the most suitable routes as outlined in Oxfordshire's Freight Strategy and Oxfordshire Lorry Routes map.	On-going and to be picked up in the freight strategy part of LTCP.
SV 2.1	Delivering cycle route upgrades and maintenance on the existing network. This includes the provision of new routes, new substantial infrastructure (including bridges), branded signs and marketing measures to provide a high quality, safe and attractive network.	See cycle update below.
SV 2.2	Securing new strategic bus services and associated infrastructure between major residential sites at Didcot, Wantage & Grove, Wallingford, Abingdon, town centres / retail and the employment sites at Milton Park, Harwell Campus, Culham Science Centre, and Oxford. A minimum of two buses per hour during the morning/evening peak travel periods is required to provide a credible level of service.	On-going.
SV 2.3	Securing improvements to existing bus services and associated infrastructure between Oxford, Didcot, Wantage & Grove, Abingdon, Wallingford and employment sites in Science Vale.	On-going.
SV 2.4	Strengthening public transport links from Didcot Parkway through improved bus connections, including segregated priority sections of route, to improve bus reliability and journey times. Bus priority measures will be investigated on the A4130 from Science Bridge into Didcot, through the Valley Park development site located to the west of Didcot; and between Wantage & Grove, Milton Park and Didcot via Steventon.	On-going.
SV 2.5	Delivering the Wantage Eastern Link Road to support developments in Wantage and Grove and provide relief to central Wantage.	Wantage Eastern Link Road (WELR) is currently in the design stage and is currently estimated to be constructed by the end of 2022, however exact timescales are still being confirmed with the contractors The various phases of WELR are being funded by money collected from Growth Deal, Homes England Marginal Viability Housing Infrastructure Fund and S106 contributions from developments in the vicinity of Wantage and Grove.
SV 2.6	Delivering Science Bridge and widening of A4130 to provide relief to Manor Bridge and support/enable development in the area including Didcot A, NE Didcot, Valley Park and NW Valley Park.	The infrastructure proposed in this policy is being delivered as part of the Housing Infrastructure Fund (HIF) project. The project is estimated to be completed by 2024.
SV 2.7	Completing the A4130 Didcot Northern Perimeter Road part 3 (NPR3), to relieve congestion on local roads, and to improve access to Didcot from the east. Supports and enables Ladygrove East development.	NPR3 is in the preliminary design phase. This scheme is linked to the delivery of the Ladygrove East housing allocation. Exact timing for delivery is still being considered.
SV 2.8	Delivering Harwell Link Road section 1 (B4493 to A417) and Harwell Link Road section 2 (Hagbourne Hill) to improve access and connections to Harwell Campus and Didcot, reduce congestion on the local network, and protect villages from unnecessary through traffic. Supports and enables Valley Park development.	Harwell Link Road was completed and opened for use on 29 th March 2018. The Hagbourne Hill scheme was completed in July 2016.

SV 2.9	Improving Harwell Campus entrance to facilitate additional trips into/out of the site (at the three main entrances on the A4185) and supplement the improved Chilton Interchange.	The Thomson Avenue entrance was completed in August 2020. There are no immediate plans for upgrades to Fermi Avenue and Curie Avenue. The requirement for mitigation at these junctions will be continually reviewed through transport assessments for subsequent growth at Harwell Campus and through continued liaison with the campus.
SV 2.10	Delivering improvements along the A417 corridor to address congestion, safety and the conflict between the volume of traffic, east-west travel, and access to the villages along this route. Elements of the strategy include junction improvements, bus stop infrastructure, footpath and cycleway improvements and speed limit reviews.	No change - the updated area strategy will consider this further.
SV 2.11	Delivering improvements at Steventon traffic lights at the A4130 / B4017 junction and improvements to Featherbed Lane. To remove the 'bottle-neck' and improve journey times to the A34, Milton Park, other Didcot employment sites and to Wantage & Grove.	 Parts of Featherbed Lane were widened in 2015. Oxfordshire County Council are currently at optioneering stage and are appraising potential interventions for Featherbed Lane and associated junctions (including Rowstock roundabout). Preferred options are to be identified within an Options Assessment Report due for completion in March 2022.
SV 2.12	Reducing congestion at Rowstock roundabout through measures to increase capacity of the junction.	See above.
SV 2.13	Delivering improved Access to Culham Science Centre (CSC) Phase 1 (new road from CSC entrance to the B4015 north of Clifton Hampden) to improve connectivity between Science Vale and the Eastern Arc of Oxford and direct access to CSC.	The infrastructure proposed in this policy is being delivered as part of the HIF project. The project is estimated to completed by 2024.
SV 2.14	Promoting schemes to provide relief to villages within Science Vale which are affected by high levels of through traffic.	No change - the updated area strategy will consider this further.
SV 2.15	Providing improvements to the A4130 between Didcot and Wallingford to reflect the volume of trips between the two towns. The ability to move reliably and safely along this corridor is important, particularly in helping to support planned employment growth in Science Vale.	No change - the updated area strategy will consider this further. Some S106 monies have been taken towards a scheme in this area.
SV 2.16	Delivering improved Access to Culham Science Centre (CSC) Phase 2 - new river crossing (between Didcot and CSC) to improve connectivity between Science Vale and the Eastern Arc of Oxford and direct access to CSC. This scheme also increases capacity for north/south movements across southern Oxfordshire and reduces pressure on the A34, whilst increasing network resilience across the Thames floodplain.	The infrastructure proposed in this policy is being delivered as part of HIF project. The project is estimated to completed by 2024.
SV 2.17	Delivering capacity improvements on the B4015 between Access to Culham Phase 1 and the A4074 to improve connectivity between Science Vale and the Eastern Arc of	The upgrading of this route is part of the scope of the optioneering exercise for the Golden Balls roundabout, this study is due to be

	Oxford.	commissioned late summer/early autumn 2021 and will take approximately 12 months to complete.
SV 2.18	Delivering capacity improvements at the Golden Balls Roundabout (junction of A4074 and B4015) to improve connectivity between Science Vale and the Eastern Arc of Oxford.	The optioneering exercise for the Golden Balls roundabout is due to be commissioned late summer/early autumn 2021 and will take approximately 12 months to complete.
SV 2.19	Delivering capacity improvements on the A4047 north of Golden Balls roundabout to improve connectivity between Science Vale and the Eastern Arc of Oxford.	The optioneering exercise for the Golden Balls roundabout is due to be commissioned late summer/early autumn 2021 and will take approximately 12 months to complete. The study will look at the need for bus priority measures north of the Golden Balls roundabout and consider the impacts of traffic growth along this corridor.
SV 2.20	Promoting capacity improvements to the A338 /A415 Frilford lights junction to improve accessibility between Wantage, Grove and Oxford.	The optioneering commenced in March 2021 and is due to conclude in April 2022. This optioneering exercise will consider all potential means of addressing the capacity issues at Frilford junction and the air quality issues within the Marcham AQMA.
SV 2.22	SV 2.22 Providing new and substantially upgraded strategic cycle routes to Milton Park, Harwell Campus and Culham Science Centre through the Science Vale cycle strategy See Cycle Strategy updates below.	
SV 2.23	Securing safe and attractive walking and cycling routes as part of planning for new developments.	See Cycle Strategy updates below.
SV 2.24	Establishing links from new development to Public Rights of Way.	On-going.
SV 2.25	Establishing a bus route between Grove, Wantage, Milton Park and Didcot.	X36 linking Grove, Wantage, Milton Park and Didcot launched in January 2021.
SV 2.26	Promoting improved sustainable access to Culham Science Centre through enhanced bus connections and improved cycle routes to Abingdon and Didcot.	See Cycle Strategy updates below.
SV 3.1	Ensuring appropriate bus access, infrastructure and service patterns to complement plans for new development and suitably serve key destinations in Didcot town centre including Didcot Parkway station, the Orchard Centre and Broadway.	On-going.
SV 3.2	Securing the delivery of capacity improvements at Jubilee Way roundabout, to improve access to the town centre and support the on-going vitality of the Orchard Centre.	Jubilee Way roundabout now forms part of Didcot Central Corridor (DCC) scheme, therefore please see update below. This a standalone scheme will be removed from the updated strategy.
SV 3.3	Central Didcot Transport Corridors (Jubilee Way to Science Bridge and the Broadway) to transform the transport corridors through central Didcot, prioritising space for public transport, cyclists and pedestrians, address pinch point junctions and improve linkages between new development sites, the rail station and the town centre.	The DCC project is at the start of the procurement stage to commission a consultant to produce a placemaking strategy and options appraisal report for the project. The scope of this work has been widened to include a larger area for consideration.

	Pedestrian and cycle network enhancements providing improved routes with better	See below for cycling update.
SV 3.4	signage to the town centre and Didcot Parkway together with better facilities at employment and residential sites, to encourage the use of sustainable, active modes of travel.	Better signage / wayfinding will be covered for certain routes in Didcot as part of the Didcot Central Corridor project.
SV 3.5	Promoting and delivering the Didcot Garden Town Green Corridors, we will work with the District councils to deliver green corridor routes for pedestrians and cyclists between the urban areas of Didcot and the surrounding countryside.	On-going.
SV 3.6	Promoting a strategic approach to planning for parking in Didcot to identify an appropriate balance of parking provision in the town and at the rail station to support town centre vitality.	On-going. Parking in the town centre will be picked up as part of the DCC study.
SV 4.1	Safeguarding and protecting the ability to provide a Southern Didcot road to relieve the B4493, southern residential roads and the town centre if significant additional development is allocated to the south of the town in the future.	Position to be reviewed in Area Strategy updates and with the District Council's Joint Local Plan work.
SV 4.2	Safeguarding and protecting the ability to provide a South Abingdon road if significant additional development is allocated to the south of the town in the future. This will provide a direct link from west Abingdon to the A415 to the east and relieve congestion in Abingdon town centre.	Position to be reviewed in Area Strategy updates and with the District Council's Joint Local Plan work.
SV 4.3	Safeguarding and protecting the ability to provide a Wantage Western Link Road if there is substantial additional development in west Wantage. This would complete the perimeter route for Wantage and provide relief to key roads within the town.	Position to be reviewed in Area Strategy updates and with the District Council's Joint Local Plan work.
SV 4.4	Safeguarding and protecting the ability to provide a station at Grove	Position to be reviewed in Area Strategy updates and with the District Council's Joint Local Plan work.
SV 4.5	Safeguarding and protecting the ability to provide A34 - Milton Park north facing slips if additional significant development comes forward in the Didcot area. This will provide a direct link between the A34 and Milton Park for traffic travelling to/from the north.	Position to be reviewed in Area Strategy updates and with the District Council's Joint Local Plan work.
SV 4.6	Safeguarding and protecting the ability to provide a Marcham bypass this may be required to help mitigate the Air Quality Management Area declared in Marcham village.	Position to be reviewed in Area Strategy updates and with the District Council's Joint Local Plan work. Further optioneering work is underway and this will inform what scheme comes forward.
SV 5.1	Secure strategic transport infrastructure contributions (including cycle schemes) from all new development based on the contribution rate per dwelling or per m2 for non-residential developments.	On-going.
SV 5.2	Secure strategic public transport service contributions for new or improved public transport services as well as bus stop infrastructure to support sustainable development.	On-going.

Science Vale Cycle Network	Our vision is for a world-class cycle network enabling users to make safe, efficient, connected journeys by bike." "Our ambition is to raise the status of cycling in the Science Vale area through the provision of innovative and high quality cycling facilities comparable with those found in the cycling countries of continental Europe, supporting the growth and investment being made in Science Vale.	See below for updates on specific routes within the Science Vale cycle network. The updated strategy will look again at the area and be formally known as the Science Vale Active Travel Network (SVATN) phase 2 and be expanded to take account of the additional allocated growth in the area (within SODC's Local Plan).
Science Vale Cycle Network - Route 1	Wantage to Harwell Campus.	This route (approx. 5000m) from West Lockinge, through Ardington Village to Hungerford Road, West Hendred is now completed as of December 2020 and allows cyclists traveling from Wantage to Harwell Campus to avoid the main roads of A417 and A4185. The rest of the route will be investigated as part of the SVATN stage 2 work.
Science Vale Cycle Network - Route 2	Wantage to Milton Park.	Steventon to Milton Park which forms part of this route, also known as the Cinder track, land has been safeguarded but landowner negotiations need to be undertaken. The route will be investigated as part of the SVATN stage 2 work.
Science Vale Cycle Network - Route 3	Abingdon to Milton Park.	 3B1 (North Peep-O-Day-Lane) was opened on 24th April 2020, 3B2 (South Peep-O-Day Lane) was opened on 15th June 2020. Routes 3C and 3D have been delivered and include Improvements to an off-road section between Milton Park and Sutton Courtenay (3D) and signage improvements along Drayton Road, Brook Street, High Street and Milton Road (3C).
Science Vale Cycle Network - Route 4	Abingdon to Harwell Campus.	The route will be investigated as part of the SVATN stage 2 work.
Science Vale Cycle Network - Route 5	Didcot to Harwell Campus.	Route 5G has been delivered and includes a new stepped cycle track (approx. 900m) along Wantage Road, between Didcot Community Hospital and the B4493 Wantage Road Roundabout being constructed by Taylor Wimpey. The rest of the route will be investigated as part of the SVATN stage 2 work.
Science Vale Cycle Network	Didcot to Milton Park.	Routes 6A and 6B have been delivered and include street lighting along north side of Milton Road, Didcot, speed limit reduction to 40mph

- Route 6		and new traffic signals/speed limit signs.
		6B includes conversion of the footway on the East side of Foxhall Road into a shared-use pedestrian/cycling facility.
		The rest of the route will be investigated as part of the SVATN stage 2 work.
Science Vale Cycle Network	Abingdon/Oxford to Culham Science Centre.	Route 7A and 7C were delivered by December 2020 and include Improvements to existing off-road tracks along Abbey Meadows and Barton Fields.
- Route 7		The rest of the route will be investigated as part of the SVATN stage 2 work.
Science Vale Cycle Network	Didcot to Culham Science Centre.	Route 8G1 was delivered on the 5 th November and include a new ramped cycle bypass lanes at two build-outs on the High Street in Long Wittenham (at the Red Barn and at No 35 High Street).
- Route 8		The rest of the route will be investigated as part of the SVATN stage 2 work.
Science Vale Cycle Network - Route 9	Grove to Wantage.	The route will be investigated as part of a Local Cycling and Walking Infrastructure Plan (LCWIP) for Wantage and Grove.
Science Vale Cycle Network - Route 10	Didcot to Wallingford.	The route will be investigated as part of the SVATN stage 2 work.
	Steventon to Milton Park.	See Wantage to Milton Park above.
Science Vale Cycle Network – not numbered	Chilton to West IIsley A34 Junction.	No change. The rest of the route will be investigated as part of the SVATN stage 2 work.
	Backhill Lane Tunnel.	Backhill Lane Tunnel was opened in November 2017.
	Berinsfield to Oxford.	The rest of the route will be investigated as part of the SVATN stage 2 work/ County strategic cycle routes work.
	Culham Village to Abingdon.	See Route 7 (Abingdon to Culham science Centre) above.

	A417 Cycle Path.	The route will be investigated as part of the SVATN stage 2 work.
	Didcot Station to Power Station Roundabout.	The Didcot LCWIP will look at potential options here.
	Cow Lane Underpass, Didcot.	The Didcot LCWIP will look at potential options here.
	Wantage Town Routes.	The Wantage and Grove LCWIP will look at potential options here.
	Other Towns and Local Schemes.	The routes will be investigated as part of the SVATN stage 2 work.
	Didcot – A Mini-Holland?	The Didcot LCWIP will look at potential options here.

Oxford Transport Strategy

Policy	Published Text	2021 Update / Context / Situation
	Page 9 - Proposed Network - "In combination with work on the Oxfordshire Science Transit and Oxfordshire Bus Strategy, the Oxford Transport Strategy (OTS) helps to define the strategic transit network for the County (shown in the schematic plan). With Oxford as the central hub, the network will improve transport links within and beyond Oxfordshire; improve access for residents; and increase the connectivity to locations of major growth."	City & District Councils' Local Plans include new housing & employment allocations including Oxford unmet need sites. Network plans to be reviewed in light of this. Bus Service Improvement Plan (BSIP) required by October 2021, with Enhanced Partnership Plan to become effective from April 2022. Network plans to be reviewed in light of this. Oxford Park & Ride study, which identified sites for outer P&R, was
MaaS Transit	Page 13 - The future of Park & Ride - "Future housing and employment growth within Oxfordshire is set to further exacerbate congestion on the A34, the outer ring-road and other corridors that feed into the city, unless traffic can be captured before it reaches them. The expansion of the current city-edge Park & Ride sites to meet forecast levels of demand would add substantially to traffic levels on already congested routes. New outer Park & Ride sites are therefore proposed for the following corridors"	completed in 2016. The strategy needs updating to take into account adopted City & District Local Plans, and associated housing allocations, expansion of Seacourt Park & Ride, & potential longer term impacts of COVID-19 on travel demand & working from home as well as major behaviour change programmes in Oxford (Connecting Oxford & Zero Emission Zone), for example. Planning application for Eynsham Park & Ride now approved, with construction expected to start in early 2022 & end late summer 2024.
	Page 14 - Corridor prioritisation - "RT and buses will be prioritised to enable smooth, fast and reliable progress through: segregation (e.g. bus lanes); selective vehicle detection and prioritisation at traffic signals; traffic reduction; traffic management (e.g. queue relocation); and removal of obstacles such as loading and parking bays"	Several corridor studies have been completed, or are underway, to consider the design of facilities for cycling and walking as well as bus services. These include radial & orbital routes within the city, such as Abingdon Road, the B4495, Banbury Road, Botley Road, Iffley Road,

	Page 10 - Oxford Station Masterplan - "The City and County Councils and Network Rail have produced a joint master plan for Oxford Station (shown right). The master plan provides a bold vision and implementation strategy for the comprehensive redevelopment and improvement of the station" Page 10 - Cowley Branch Line - "The Cowley branch line is currently used only for transporting freight by BMW. However, the line's proximity to the new and expanding employment area of the southern Eastern Arc, suggests that it could play a key role in future increased transportation of both freight and passengers"	 Woodstock Road, & approaches to Oxford including A44, A4165 & B480. Botley Road improvements (Phase 1) are already underway with scheme completion expected by May 2022. Funding, via the Oxfordshire Growth Deal, has also been secured for designing improvements on Banbury Road & Woodstock Road, including implementation on Woodstock Road. Connecting Oxford proposals allow for reconsideration of how highway space is redistributed and prioritised, given a low traffic environment. A40 'integrated bus lane' construction expected to be completed by March 2024 subject to gaining planning permission. Adopted Supplementary Planning Document (SPD) for Oxford Station is being updated with the Oxford Station Masterplan at options development stage. A public consultation is currently programmed to launch in December 2021 / January 2022. The Oxfordshire Rail Corridor published in June 2021; assesses the impact of planned growth in jobs and housing on Oxfordshire's rail system and identifies the role that rail can play to support the delivery of that growth. The Cowley Brach Line is within the scope of the study.
Walking and cycling	Page 21 - Enhancing the cycle network - "Cycle route enhancements are needed to provide safe and direct access to employment, educational and commercial destinations, but also to extend coverage across residential areas. Achieving this will require a combination of high quality routes providing access to key destinations, better cycle parking and other measures which make cycling easier and more attractive for short and medium-distance tripsWe propose a network based on a hierarchy of Cycle Super Routes and Premium Routes (shown in the figure opposite) and Connector Routes linking major origins and destinations"	Several corridor studies have been completed, or are underway, to consider the design of facilities for cycling and walking as well as bus services. These include radial & orbital routes within the city, such as Abingdon Road, the B4495, Banbury Road, Botley Road, Iffley Road, Woodstock Road, & approaches to Oxford including A44, A4165 & B480. Botley Road improvements (Phase 1) are already underway with scheme completion expected by May 2022. Funding, via the Oxfordshire Growth Deal, has also been secured for designing improvements on Banbury Road & Woodstock Road, including implementation on Woodstock Road. Connecting Oxford proposals allow for reconsideration of how highway space is redistributed and prioritised, given a low traffic environment. The Oxford Local Cycling & Walking Infrastructure Plan (LCWIP), adopted by the county council in 2020, sets out a programme & specific measures to bring about a much more developed cycling and walking network for Oxford. In updating the OTS the Oxford LCWIP needs to be taken into account. Various schemes including Low Traffic Neighbourhoods, Quietway's & Quickways being introduced in Oxford, & funded by the Department for Transport's Active Travel Fund, to reallocate road space to cyclists and

	Page 24 - Encouraging walking - "There is a need for major improvements to public realm and 'sense of place' in the city centre. In the short term, the pedestrianisation of George Street and Queen Street, as well as public realm improvements to St Giles, Magdalen Street and Frideswide Square will greatly improve the quality of public place within the city centre. By 2025, the establishment of the city periphery transit terminals and traffic control measures will allow Park End Street, New Road, Castle Street and Norfolk Street to become an extension of the low trafficked central core and will provide an almost uninterrupted walking route from the station to the centre. In the longer term, the ambitions for shifting bus movements underground will allow for more radical public realm improvements on High Street and St Aldates where opportunities are currently limited due to their key role as the only access to the centre from the east."	 pedestrians and create an environment that is safer for walking and cycling. Several schemes have been introduced, or are underway, to improve & develop off-road quieter cycle routes in Oxford, including towpath & waterway upgrades, to provide alternatives to the main road network. Pedestrianisation of city centre streets is dependent on effective traffic reduction which is already being investigated as part of the Connecting Oxford plan, and to a lesser extent, the Zero Emission Zone (ZEZ). The strategy for city centre movement, including public realm, needs to be updated & further developed taking into account these proposals and their expected traffic reduction benefits. The county & city councils commissioned the City Centre Movement & Public Realm Strategy in 2018, which puts forward options for traffic movement and the public realm in Oxford city centre.
Managing Traffic & Travel Demand	Page 18 - Zero Emission Zone - "Through the application of a Traffic Regulation Condition, Oxford city centre is already a Low Emission Zone and operators have made great efforts in delivering vehicles which met Euro V emission standards, and are working on introducing even cleaner technologies in the near future. However, the ambition of the OTS is to start a city centre zero-emission zone for all vehicles by 2020, with the zone being gradually expanded over time as the required infrastructure and technology develops. This will support objectives to improve air quality and targets to reduce emissions from vehicles."	A final Zero Emission Zone (ZEZ) Pilot scheme was approved by the county & city councils in March 2021, with implementation expected later 2021. A wider ZEZ, covering most of Oxford city centre, is also planned subject to the outcomes of further technical work & consultation. The ZEZ will be enforced via an emissions-based local charging scheme. A "Euro VI" Low Emission Zone for local buses was agreed in 2019. This was due to come into effect in December 2020 but was delayed because of COVID-19. It may now be superseded by the Zero Emission Bus Regional Areas (ZEBRA) scheme if successful. In response to the climate emergency the county council has published its declaration ' <i>Climate Action for a Thriving Oxfordshire</i> ' setting out a commitment to be a zero-carbon organisation by 2030, and fully playing its part in creating a zero-carbon Oxfordshire. This includes publication of its Climate Action Framework. Oxford City Council's Air Quality Action Plan 2021-25 (approved by city Cabinet on 20 January 2020), which amongst other things, includes a local target to reduce nitrogen dioxide concentrations to 30 μg/m3 (significantly lower than the current legal limit value of 40 μg/m3) by 2025. Oxford City Council's Net Zero Action Plan (March 2021) sets out a net zero-carbon city by 2040 or earlier.

I	1
	The government released its Decarbonisation Plan in July 2021.
Page 28 - Workplace Parking Levy - "within Oxford it is proposed, subject to further	The Connecting Oxford plan, which includes proposals for a workplace
work and consultation, that a city-wide Workplace parking levy (WPL) is introduced."	parking levy & traffic filters in Oxford city, was published in October
Page 29 - Traffic Filters - "it is proposed that traffic levels are reduced in the longer	2019. Implementation is expected from 2023, subject to the outcomes
term by placing further restrictions on through traffic (whilst allowing unimpeded bus	of further technical work & consultation.
movements) by implementing access controls. These restriction points could be full or	
part-time closures – similar to the existing bus gates – or road user charging points."	
Page 28 - Controlled Parking Zones - "Growth in the city, coupled with demand	The Oxford Controlled Parking Zone (CPZ) programme was approved
management measures – in particular WPL – will mean further expansion of Controlled	by the county's Cabinet Member for Environment in June 2019.
Parking Zones (CPZs) is required in the city to ensure that parking is not just displaced	Several CPZ schemes have since been introduced with a further 5
to residential streets. Large parts of the city are already covered by CPZs and where	schemes planned for late 2021 or early 2022, subject to the outcomes
these have been implemented they have been extremely successful in removing	of formal consultation.
commuter parking. Further work will be required to understand where additional CPZs	
are needed along with consultation with local residents. Over time is likely that the	
majority of streets in the city will be covered by parking restrictions."	Evilation of Cutord attainment will pood to be reviewed
Page 30 - Freight/Deliveries - "Demand forecasting for 2031 indicates that around 2,500	Freight & deliveries in Oxford city centre will need to be reviewed,
HGV trips will be made to, from and within the city between 8am and 6pm per day, over	including consideration of freight consolidation, in light of Connecting Oxford & the Zero Emission Zone proposals. This will also need to
a third of which would occur during the morning peak hour. To reduce the impact of freight on congestion, noise and air quality, the following measures will be developed:	take account of COVID-19 impacts & increasing use of the internet to
delivery & Servicing Plans; construction Logistics Plans; out of hours deliveries; freight	access services and for purchasing goods etc.
will be expected to comply with increasing emissions requirements; local consolidation	access services and for purchasing goods etc.
points; and freight consolidation centres for business, retail and construction."	
Page 27 - Highway Capacity Improvements - "The existing policy of improving the key	Upgrades to Cutteslowe & Wolvercote Roundabouts were completed in
ring road interchanges is consistent with the proposal to remove trips from the 'inner ring	2016.
road' (the B4495) and other inner city routes. This will be continued in the short-term with	National Highways is in the early stages of exploring opportunities to
the schemes at Cutteslowe and Wolvercote Roundabouts; whilst longer term plans at the	
A34 Botley and Peartree interchanges are being considered by National Highways,	M40.
along with Intelligent Transport Systems (ITS) such as Variable Message Signs and	
variable speed limits to be applied along the A34 corridor. The proposed ring road	Peartree Interchange sustainable transport improvements are being
improvements are shown on the plan opposite."	bought forward through the Oxfordshire Growth Deal.